Walkway Over the Hudson Map publishing services provided by Luminary Publishing.

845-834-2867 | www.nysparks.com State Historic Park Walkway Over the Hudson



800-342-5826 | www.ulstercountyalive.com 10 Westbrook Lane, Kingston Ulster County Tourism

moo.msiruotseadotub.www, [Effs-244-008 Ste. Q-17, 3 Neptune Road, Poughkeepsie Dutchess County Tourism

#### TOURISM INFORMATION

Newburgh, 845-564-2100 Stewart International Airport (SWF) Albany, 518-242-2200; 518-242-2299 Albany International Airport (ALB)

#### **А**ІВРОЯТ**У**

842-340-3333 New Paltz Loop, Ulster-Poughkeepsie Link Ulster County Area Transit (UCAT)

> 8727-977-008 Pine Hill Trailways

> > BUSES

**TRAINS** 

0697-587-578 Dutchess County Loop Bus System **City of Poughkeepsie Bus Service** 845-451-4118

9998-898-008 Adirondack Trailways

ołni.stm.www | 0094-SEZ-SIS Discount packages and travel information: 800-872-7245 | www.amtrak.com Stations: Hudson, Rhinecliff, Poughkeepsie.

Resources

everyone's talking about! Come to the Walkway...and see what

they succeeded. another century. Thankfully, against all odds, that will keep contributing to our society for Age into something new and vital, something transform a crippled relic of the Industrial people of the Hudson Valley vowed to and our spirit, and stands today because the preserve the best of our history, our culture, represents a people's shared desire to The Walkway is truly a special place. It

to reflect in an especially pleasant setting. below, to immerse themselves in solitude, and the picturesque Hudson River flowing 212 feet its mighty steel trusses. They come to gaze at stroll, cycle, walk, jog, and roller blade over the sky has drawn 750,000 visitors who on October 3, 2009, this grand pathway in Historic Park. Since it opened to the public the Walkway Over the Hudson State There is something truly captivating about

# A Truly Unique Park





81 Huguenot Street, New Paltz, NY, 12561

programs offered year round. basis April through December. Grounds open and DuBois Fort Visitor Center is open on a walk-in Special programs are offered year-round. The

WHY? marshland nature walk. Walk the Rail Trail. Make Singulat. village setting. Visit our museum shop. Hike our See their colonial stone houses in their orginal Special. That spirit remains strong in New Paltz today. independence came out of their conviction founded a new community — New Paltz. Their





**ZTJ**Aq

# **Fun Facts About** the Walkway

- At 6,767 feet (or 1.28 miles) the Walkway Over the Hudson is the world's longest elevated
- The Walkway soars 212 feet above the Hudson River and continues 130 feet below the river's surface to compacted gravel
- The Walkway's deck is comprised of 973 prefabricated concrete panels, each weighing up to 15 tons. The deck is 24-feet wide with a 4-foot 6-inch
- A series of LED-filled tubes provide lighting for occasional night-time use. More than 81,000 electricity.
- First proposed in 1855, the idea of building a railroad bridge at Poughkeepsie was ridiculed. After the Civil War, the idea was taken more seriously. Successful construction began in 1886. From then it took three years and thousands of workers to
- It's estimated that nearly 1 million rivets are used to hold the 20,000 tons of steel together. Each of the 4 river piers contains 40,000 tons of timber, stone and concrete.
- The original construction cost to complete the bridge in 1888 was \$3.6 million. The cost to reconstruct the Walkway in 2009 was \$38 million. The cost to demolish the structure would have been well over \$50 million.
- Additional riverfront access is planned via an elevator and staircase. The 7-by-12-foot elevator car will hold 25 people, accommodate bicycles, and provide views of the Hudson Valley through glass.



# **A Brief History**

When you visit the Walkway Over the Hudson State Historic Park you'll be standing on an important pillar of American history. Before it became the Walkway, this massive 1.28-mile steel structure was known as the Poughkeepsie-Highland Railroad Bridge, an Industrial Age superstar that once bore the weight of 3,500 freight cars a day!

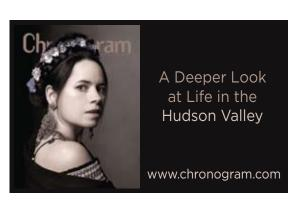
When trains began rumbling over the bridge in 1888, it was the longest bridge in the world a title it held for over a year. It became a key transportation hub linking western raw materials to eastern industrial centers, until a fire in 1974 crippled the railroad bridge and it fell into disrepair and an uncertain future.

It took another 35 years before a grassroots nonprofit called Walkway Over the Hudson was able to successfully galvanize public and private support in the Hudson Valley and statewide to save the historic bridge and transform it into the Walkway State Park.

The bridge re-opened on October 3, 2009 after a two-year construction effort. Today the Walkway is the longest elevated pedestrian park in the world, returning it to the record books after 121 years!







present pleasant diversions for travelers in both and Town of LloydWaterfront dining and parks found throughout the City of Poughkeepsie eateries, shops, and cultural attractions to be encouraged to explore any of the numerous fine the Walkway (dogs welcome), visitors are nearby parking lots. After a jog or stroll along park along the north side of the road or in 87 Haviland Road entrance, where drivers may rural experience with park access provided via the The west entrance offers Walkway visitors a parking options for those coming by automobile. Each entrance features on-street and off-street Washington Street and at 61 Parker Avenue. a taxi to the park's eastern entrances on Poughkeepsie Train Station can walk or take (Ulster County). Visitors arriving via the with the Town of Lloyd, which includes Highland links the City of Poughkeepsie (Dutchess County) Walkway Over the Hudson State Historic Park

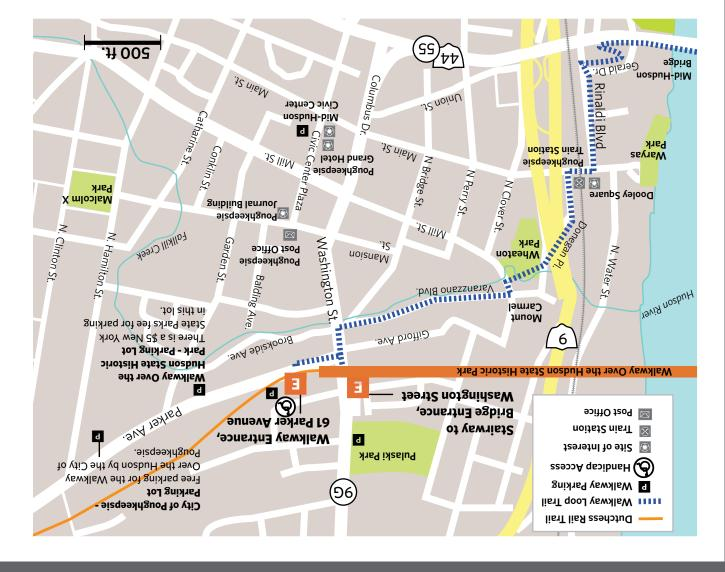
# Walking the Walkway




Parker Ave. There is also a large fee lot at the park entrance. Washington Streets, and free lots on Washington St. and is free on-street parking located on Brookside, Taylor, and bridge is located at 61 Parker Ave. in Poughkeepsie. There fee-based lot at the park entrance. On the east side, the Rail Trail. There is free parking along Haviland Rd., and a in Highland. It is also accessible through the Hudson Valley On the west side, the bridge is located at 87 Haviland Rd. Access & Parking

Walkway is just a 5-minute ride. Taxi: Taxis are available at the Poughkeepsie Station and the signs on the street. station through the lobby and follow the Walkway Loop trail Walkway is a 20-minute walk from the station. Exit the Walking from the train station: The entrance to the Take the Metro-North Hudson Line to the Poughkeepsie

Getting there by Train





## **Become a Member**

The nonprofit group Walkway Over the Hudson serves as a "friends group" providing vital support for the Walkway, which is operated by the New York State Office of Parks, Recreation, and Historic Preservation. The friends group oversees fundraising and planning efforts aimed at improving the park and presents programming and events designed to educate and entertain the park's many visitors. The Walkway group also recruits volunteers

to serve as docents, ambassadors, and support staff. This critical mission depends upon committed and engaged members. Please consider supporting the Walkway by becoming a member of the Walkway Over the Hudson friends group.

Visit www.walkway.org to learn how to become a Walkway member or contribute to this extraordinary recreational resource.



#### A walk in the park, **Ulster County style.**

Not all walks in the park are equal. And our park, the Catskill Park, just 90 minutes from New York City, encompasses 750,000 acres of unsurpassed beauty with the highest mountain in the Catskill Range (Slide Mountain). We also have the best rock climbing on the east coast (the Shawangunk Ridge) and more than 350 miles of hiking and biking trails for your wilderness experience.

So the next time you are looking for a walk in the park, try ours. Ulster County awaits you.

## ulstercountyalive.com

Call 1-800-342-5826 for a FREE Travel Guide.


I W N Y

I LOVE NEW YORK logo is a registered trademark/service mark of the NYS Dept. of Economic Development, used with permission.



WALKWAY **能HUDSON** 


POUGHKEEPSIE, NEW YORK VICINITY MAP & GUIDE





Located on the banks of the Hudson River Open year round Featuring 2 floors of interactive exhibits for children ages 0-10 years old. Birthday parties, playgroups, performances, summer camp and much more! Admission: \$6 per person; children under 1 and members are free! 75 North Water St, Poughkeepsie | (845) 471-0589 www.mhcm.org










3.9 miles west, NY-55W/US-44W, 9W N









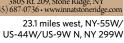
US-44W, US-9W N

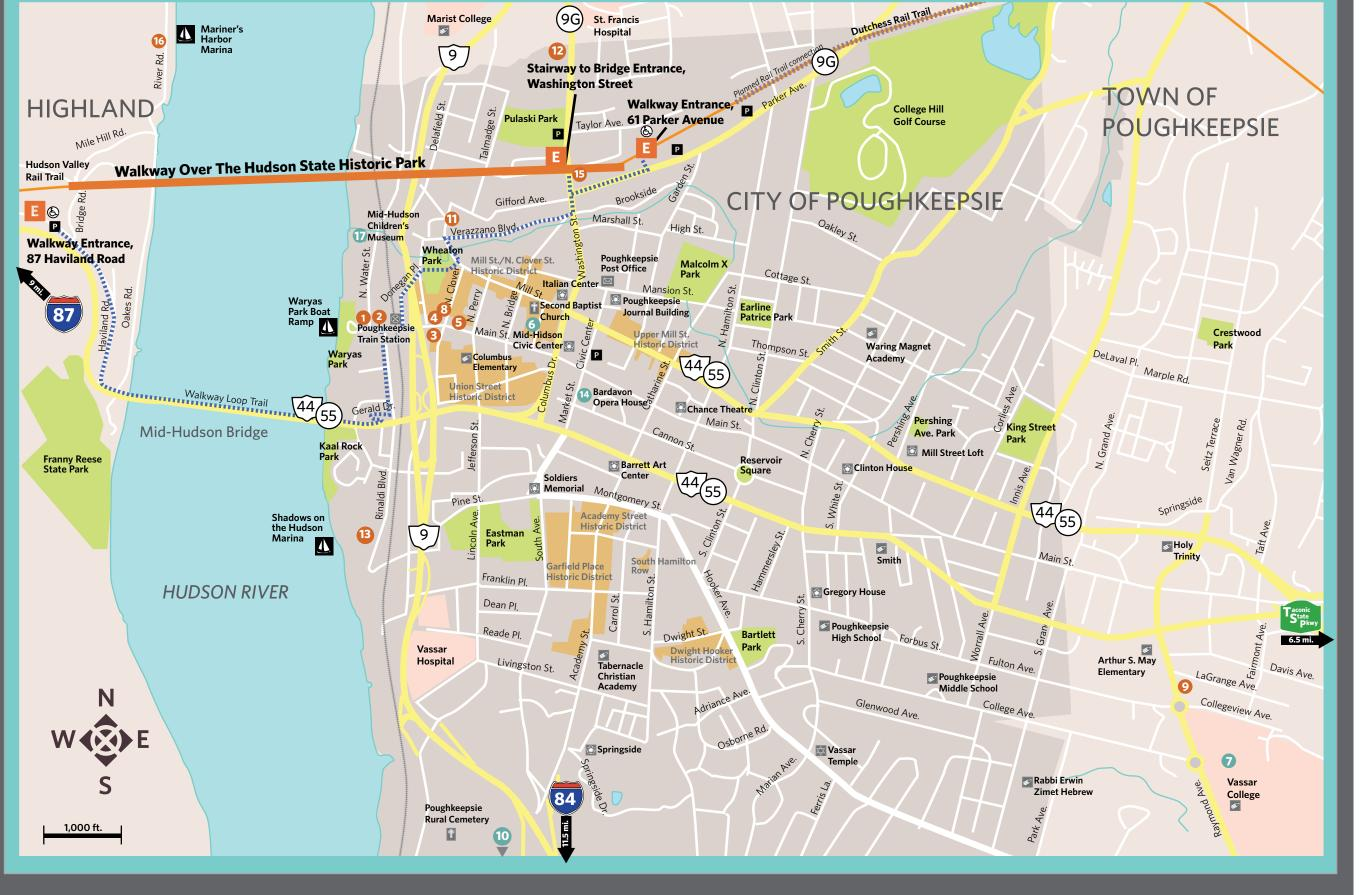












### Other Places of Interest

#### TO THE NORTH

**Culinary Institute of America:** 3 miles north on Route 9 (1946 Campus Drive, Hyde Park)

Franklin D. Roosevelt National Historic Site: 4.4 miles north on Route 9 (4097 Albany Post Road,

**Eleanor Roosevelt Center, Val-Kill:** 4.1 miles north on Route 9G (56 Valkill Park Road, Hyde Park)

#### Ogden Mills & Ruth Livingston Mills State Park: 10.3 miles north on Route 9 (79 Old Post Road,

**Vanderbilt Mansion National Historic Site:** 6.3 miles north on Route 9 (119 Vanderbilt Park Road,

**Village of Rhinebeck:** 16 miles north on Route 9 Village of Red Hook: 21.3 miles north on Route 9

Wilderstein Historic Site: 14.9 miles north on

Route 9 (330 Morton Road, Rhinebeck)

miles south on Route 9 (2683 South Road, Poughkeepsie)

Village of Fishkill: 14.2 miles south on Route 9 **City of Beacon:** 17.8 miles south on Route 9 and

#### TO THE EAST

**James Baird State Park:** 9.9 miles east on Route 55 **Pleasant Valley:** 8.6 miles east on Route 44

Village of Millbrook: 16.7 miles east on Route 44

44/55 W to 9W N to 299 W

Hamlet of Highland: 3.9 miles west, 44/55W to 9W N

**Lake Minnewaska State Park:** 25.4 miles west on Route 44/55

Mohonk Mountain House: 16.5 miles north west, 44/55 W to 9W N to 299 W

Distances are from Walkway State Park's Poughkeepsie entrance at 61 Parker Avenue.

# Map Key

Temple Walkway entrance Thurch

P Walkway Parking Site of Interest Marina/Boat Ramp Post Office # Activity/Tourism

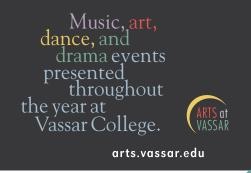
Train Station School

#### # Eatery/Bar Dutchess Rail Trail Handicap access Walkway Loop Trail, 3.6 miles

Historic District

# Dia:Beacon munity Free Days 845 440 0100 info@diaart.org www.diaart.org

17.4 miles south on Route 9 and Route 91



20 shops & over 40 antique dealers food, coffee, art & oh...that view! 10 Main St, New Paltz, NY (845) 255-1403 WaterStreetMarket.com

12.2 miles west, NY-55W/US-44W, Route 9W N to 299W



Museum and grounds open daily 10AM - 5PM
Treat the entire family to a once in a lifetime experience. Up to four passengers can fly in the open cockpit of the 1929 New Standard biplane

(845) 752-3200 · www.oldrhinebeck.org 21.4 miles, NY-55W/US-44W, North on Route 9





TEA & COFFEEHOUSE 44 Raymond Avenue Poughkeepsie, NY



Your Neighborhood

Coffeehouse

A great place to be!









