

JAMES BAIRD STATE PARK

Draft Master Plan and Draft Environmental Impact Statement

Public Meeting- January 5, 2022, 2:30 p.m. – 4:00 p.m.













The draft plan/DEIS is available on the OPRHP website at: https://parks.ny.gov/inside-our-agency/master-plans.aspx

- Your microphone will be muted automatically when you enter the meeting (see button, below left - button is red when muted).
- You may write comments in the chat box at any time (click on black button, shown below right).
- Please remain muted until the comment period following the presentation.

 Choose Raise Hand during comment period

 Microphone

 Chat

 Choose Raise Hand

 Choose Raise

Welcome!

Today's OPRHP Participants

OPRHP Regional Staff

Linda Cooper, Regional Director Taconic Region

Kevin O'Brien, Park Manager James Baird State Park

OPRHP Staff - Albany

Diana Carter, Assistant Division Director for Planning and Analysis, Albany

Nancy Stoner, Environmental Analyst Albany

Tana Bigelow, Park Planner Albany





Today's Presentation



Master Planning Process & Content



The Park and its Resources



Draft Plan Highlights



Environmental Review



Next Steps & Timeline




Comments



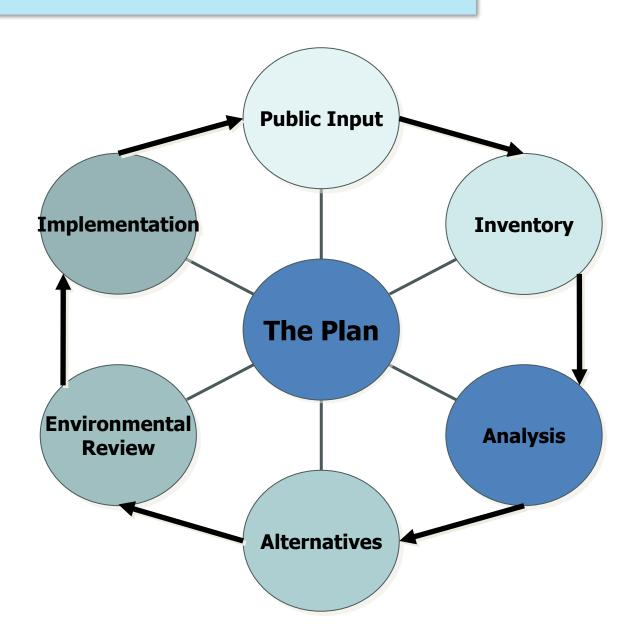
Welcoming Remarks

Linda Cooper, Regional Director Taconic Region





The Master Plan Process





Why develop a Master Plan?

Master plans offer a detailed blueprint to revitalize a park in a thoughtful and cost-effective manner. A plan addresses:

- Cultural and Historic Resources
- Natural Resource Stewardship
- Recreational Needs
- Interpretation
- New Opportunities
- Aging Infrastructure
- Changes in Use
- Operational Issues
- New and Existing Threats



Vision Statement

James Baird State Park will be an accessible year-round destination offering a variety of events and diverse recreational opportunities while providing a healthy natural ecosystem that protects and enhances habitat for sensitive and significant species.





What's in a Master Plan?

A Master Plan includes several components...

I. The Master Plan **Document:**

- Introduction to the Park
- Site Description & **History**
- Action Items
- Implementation **Priorities**



Master Plan Components

II. The Environmental Impact Statement (DEIS) includes...

- Environmental Setting
- Alternatives & Analysis
- Preferred Alternatives
- Environmental Impacts & Mitigation
- Appendices



Master Plan Components

III. Master Plan Map



Recreational Resource Protection and Enhancement



· Retrofit the bathhouse as an events venue with facilities for caterers, ADA accessible restrooms, upgraded utilities, and a large-scale pavilion that can accommodate up to 500 guests.



· Upgrade existing bandshell: rehabilitate structure, regrade area, and remove pavement to provide discrete performance space with visual separation from parking lot.



- · Design and construct a new day-use area parking lot that incorporates green infrastructure elements.
- · Expand the golf clubhouse parking lot to accommodate anticipated demand, including overflow.



Picnic Shelters

· Make improvements to picnic shelters; improve path from shelters to day use area, upgrade comfort stations and upgrade utilities.

- · Create a multi-purpose court at the former roller rink (for e.g. basketball, lacrosse wall, street hockey).





Natural Elements

Dutchess County Wetland complexes





Blanding's turtle (*Emydoidea blandingii*)

Invasive species







Cultural Elements

Historic Bathhouse





Rural Vistas

Historic Bandshell





Recreation Elements

Day Use Recreation



Playground



Picnic Area





Recreation Elements



Golf Course



Clubhouse

Driving Range







Maintenance, Operations & Infrastructure Elements



Maintenance facility



Park Signage

Park Buildings





Park Goals

Natural Resource Goals

Expand protected habitat and create new habitat for key species.

Expand invasive species management efforts at the park.

Cultural Resource Goals

Identify cultural resources at the park and provide parameters for protection, preservation, rehabilitation, and re-use of both designed structures and the landscape.

Recreational Resource Goals

Redevelop infrastructure and amenities in the day use area to help transform the park into a revitalized destination for events and recreation.

Operations/Maintenance and Infrastructure Goals

Provide an efficient and up-to-date maintenance area, buildings, and associated infrastructure, with new and retrofitted elements.

Education and Outreach Goals

Enhance education and outreach, including publicity, programming, and partnerships to encourage a diverse range of people to visit the park.



Protecting the Park's Wildlife and Key Habitat



Look for opportunities to enhance, protect and expand wetlands areas and streambanks



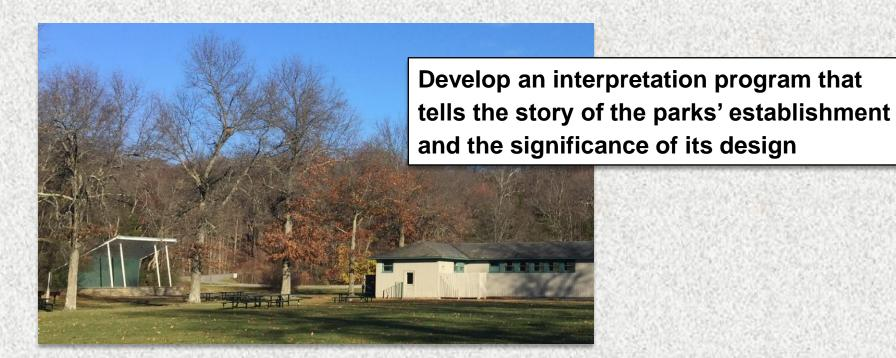
Provide more pollinator habitat at the park

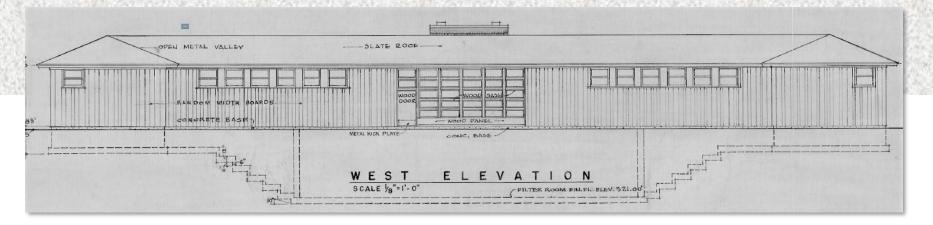


Expand and improve habitat for Turtles of Conservation Concern



Protecting and Enhancing the Park's Cultural Resources







Day Use Area Upgrades



Redevelop the day-use area parking lot to improve circulation, reduce impervious surface, and incorporate environmentally friendly features

Provide an accessible walking path near the playground with seating and shade structures



Recreation



Retrofit the historic bathhouse to accommodate larger events




Actions for Recreation



Install a disc golf course



Actions for Recreation





Improvements to Operations & Infrastructure





Improving the Park's Operations & Infrastructure



Improve the park's entrance with clear signage and plantings to provide a more defined arrival experience.



Improving the Park's Operations & Infrastructure



Upgrade the park's electric infrastructure to provide reliable service for current needs and planned park development.



Environmental Review



State Environmental **Quality Review Act** (SEQR)

Environmental Impacts & Mitigation

Protecting the park's resources:

- Natural resources
- Scenic, cultural, historic, and archaeological elements
- Proposed actions will be reviewed for consistency with the Master Plan/EIS.





Environmental Impacts & Mitigation

- Some physical change to the land where new recreation facilities will be developed
- To reduce new disturbance, new facilities are generally located in the core area of the park that is already developed and will result in minimal new land disturbance
- Majority of the park will remain in its current condition
- Minimize impervious surfaces and use green design as feasible

© Next Steps

Public Notice of Draft Plan Completion, Public Meeting Date, and Start of Comment Period



Dec. 15, 2021

End of Comment Period for Draft MP/DEIS



January 21, 2022

Statement of Findings/
Agency Action

Master Plan/EIS Adopted



April 2022 (Min. 10 days following NOC)

January 5, 2022



Draft Master
Plan/EIS
Public Meeting

March 2022



Notice of Completion
(NOC)
FEIS published;
Final MP/FEIS distributed



Implementation

What happens once the plan is adopted?

- Implementation is determined by:
 - Availability of Funding
 - Availability of Staff
 - Need to balance investments throughout OPRHP system
- Additional review processes for specific projects may be required:
 - SEQR
 - Section 14.09 (historic preservation considerations)
 - Design review -- specific projects

The master plan provides a blueprint for capital improvements and operational enhancements to the Park for the next ten to fifteen years.



How to Provide Input on the Plan



Make a comment today (verbal or via Chat Box)



Send an email by <u>January 21, 2022</u> to:

JamesBaird.plan@parks.ny.gov



Send written comments (postmarked by January 21, 2022) to:

Tana Bigelow, Park Planner **OPRHP** 625 Broadway, 2nd Floor, Albany, NY 12238



View copies of the Draft Master plan/DEIS at: https://parks.ny.gov/inside-our-agency/master-plans.aspx



A recording of this meeting will be available on the OPRHP website.

ALL ideas/ suggestions are welcome!

