

Audio:

- You're muted automatically when entering the meeting.
- During Public Comment, you may raise your virtual hand to be unmuted to ask a question/share a comment.

Chat:


• You can write a question/comment in the chat box anytime during the presentation.

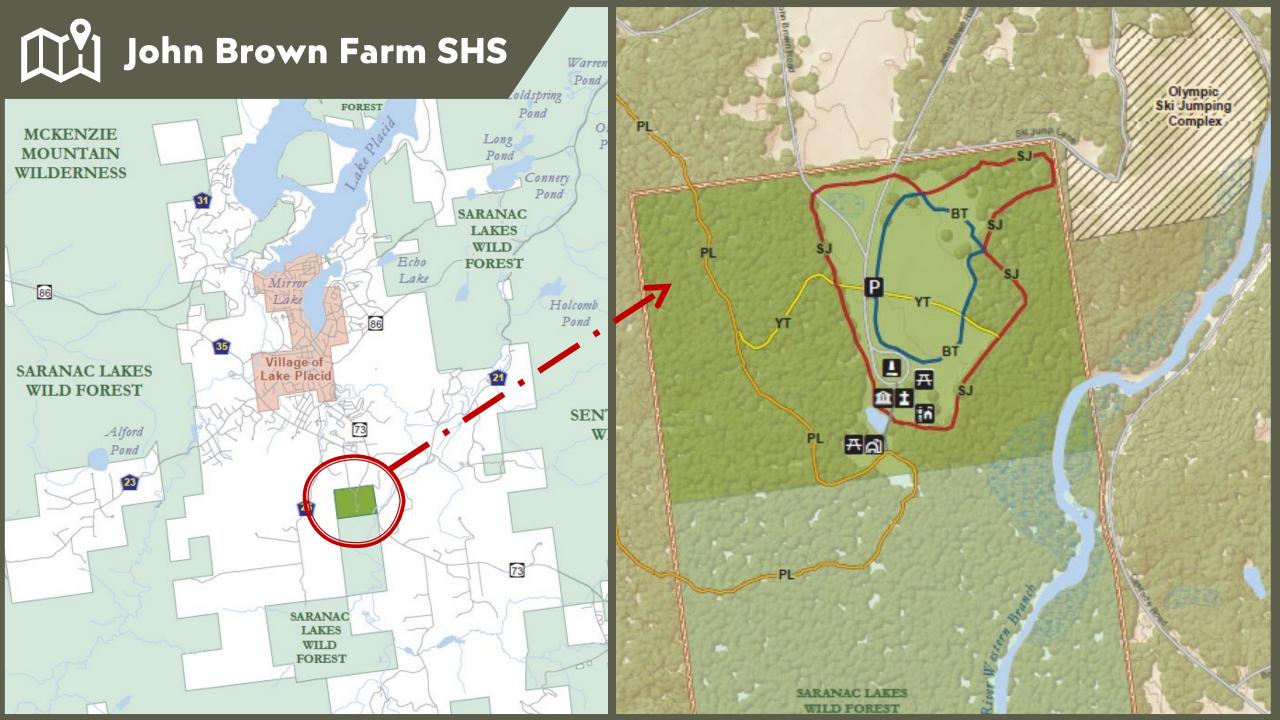






- Welcoming Remarks
- What is a Unit Management Plan?
- Adirondack Park State Land Master Plan
- Overview of John Brown Farm SHS
- UMP Planning Timeline
- Public Comment








- Sets forth the management objectives for the protection and rehabilitation of the Historic Site's cultural, natural, and recreational resources consistent with carrying capacity.
- Helps agencies to better meet the needs and interests of visitors.
- Developed in compliance with the Adirondack Park State Land Master Plan.





- Assemble interdisciplinary, interagency team
- Inventory and assess the site's cultural, natural, and recreational resources
- Obtain and integrate public input
- Identify opportunities for use and recreation
- Consider the ability of the resources and ecosystems to accommodate public use
- Create management objectives consistent with land management guidelines




Management Topics Overview













Management Topics Overview

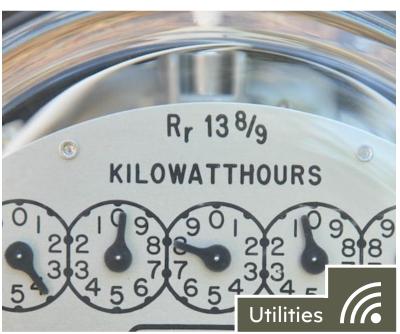













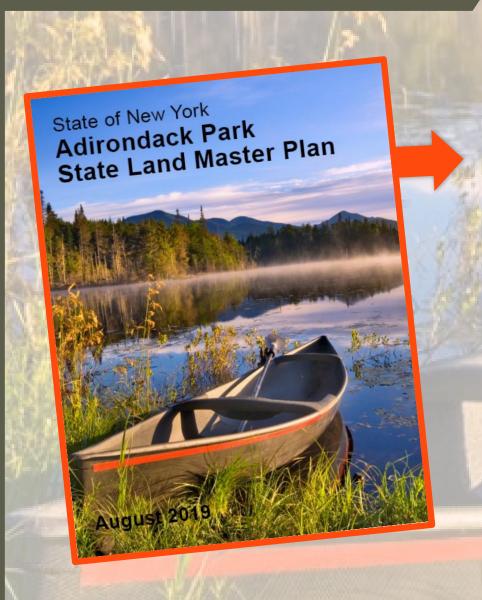


- Release Draft UMP/DEIS for public comment (minimum 30 days of comment)
- Review public comments and revise Draft UMP/DEIS as appropriate
- Provide Final Draft UMP & DEIS to APA Board for review
- Public review of Final Draft UMP/DEIS
- Determination by APA Board
- Commissioners approve Final UMP/FEIS






Adirondack Park State Land Master Plan



HISTORIC

Definition

Historic areas are locations of buildings, structures or sites owned by the state (other than the Adirondack Forest Preserve itself) that are significant in the history, architecture, archeology or culture of the Adirondack Park, the state or the nation; that fall into one of the following categories;




-- properties listed on the National Register of Historic Places;

-- properties recommended for nomination by the Committee on Registers of the New York State Board for Historic Preservation; and that are of a scale, character and location appropriate for designation as an historic area under this master plan and the state has committed resources to manage such areas primarily for historic objectives.

Designation of Historic Areas

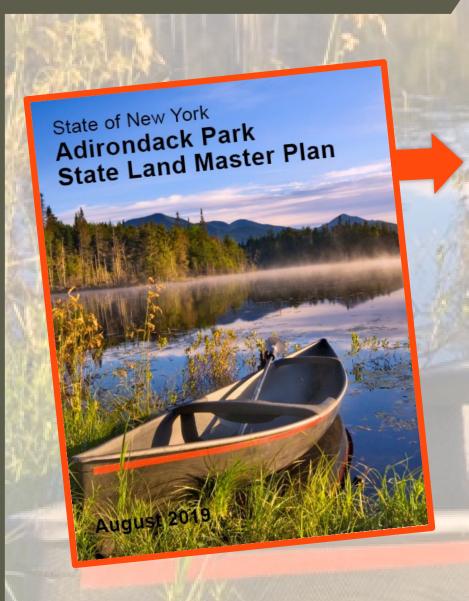
Five historic areas, Crown Point,

John Brown's Farm,
Camp Santanoni,
Hurricane Mountain Fire Tower and St.
Regis Mountain Fire Tower result from
the application of the above criteria and
are delineated on the map forming part
of this master plan.





Adirondack Park State Land Master Plan



HISTORIC

Definition

Historic areas are locations of buildings, structures or sites owned by the state (other than the Adirondack Forest Preserve itself) that are significant in the history, architecture, archeology or culture of the Adirondack Park, the state or the nation; that fall into one of the following categories;

- -- state historic sites;
- -- properties listed on the National Register of Historic Places;
- -- properties recommended for nomination by the Committee on Registers of the New York State Board for Historic Preservation; and that are of a scale, character and location appropriate for designation as an historic area under this master plan and the state has committed resources to manage such areas primarily for historic objectives.

Designation of Historic Areas

Five historic areas, Crown Point, John Brown's Farm, Camp Santanoni, Hurricane Mountain Fire Tower and St. Regis Mountain Fire Tower result from the application of the above criteria and are delineated on the map forming part of this master plan.

Guidelines for Management and Use

Basic guidelines

- The primary management guidelines for historic areas will be to preserve the quality and character of the historic resources, that is, to the greatest extent feasible, in a setting and on a scale in harmony with the relatively wild and undeveloped character of the Adirondack Park.
- All historic areas will be designed, managed and interpreted so as to blend with the Adirondack environment and have the minimum adverse impact possible on surrounding state lands and nearby private holdings.
- Construction and development activities in historic areas will:
- avoid material alteration of wetlands;
- minimize extensive topographical alterations;
 - -- limit vegetative clearing; and,
- preserve the scenic, natural and open space resources of the historic area.

Each historic area will be designed, managed and interpreted in conformity with a special historic area unit management plan for the area, filed with and approved by the Agency after public hearing as being consistent with this master plan. Special unit management plans will be prepared in consultation with the Agency for the two existing historic areas as soon as possible. No new structures or improvements at existing or proposed historic areas will be constructed prior to the approval of such special unit management plans. Such structures and improvements will conform to this master plan and special historic area unit management plans.





- 1800: Born in Connecticut
- 1849: Purchases 270 acres of land in North Elba to assist free Black families who settled "Timbuctoo"
- 1855: Leaves North Elba to join anti-slavery campaign in Kansas Territory
- · 1859

Oct. 16 - 19:

Leads armed raid at Harpers Ferry, and is captured after three days

Oct. 27 - 31:

Trial by grand jury; found guilty on all charges


Dec. 2:

Executed in Charles Town, present-day West Virginia

Dec. 8:

Buried in North Elba

• 1866: Mary Brown sells the farm







Deeded to New York StateJuly 1896

Estimated Site Attendance

2020-21: 74,9362021-22: 56,347











National Register of Historic Places June 19, 1972

National Historic <u>Landmark</u> August 6, 1998

NPS Underground Railroad Network to Freedom Site October 18, 2022



Planning Team (aka Core Team)

NYS Office of Parks, Recreation and Historic Preservation

New York State Department of Environmental Conservation

Adirondack Park Agency

John Brown Lives!



Previous Planning



By HAROLD FABER

SOME THE VALUE AND THE VALU

simple memorial that it now is.

At present, the farm contains the graves, with a memorial plaque mounted on a huge boulder, surrounded by an iron fence, a small farmhouse and a caretaker's cottage. At the entrance to the 24-acre farm is a bronze to the back and a caretaking out the scription "His Soul Goes Marching On."



Brown's body lies in graveyard to the right of house on farm that he bought in North Elba, N.Y. Olympic ski-jump

its application.
The Lake Placid News recently re-

1978

JOHN BROWN FARM HISTORIC

1988



Historic andCultural Resources












Natural Resources & Stewardship













Recreation











Interpretation & Education














2021-2022 Public Programs



Winter

First Day Hike Stargazing Full Moon Hike Sleigh Rides

Spring

Guided Cemetery Tour John Brown Day John Brown Birthday Memorial Wreath Laying







<u>Summer</u>

Juneteenth
Adirondack Family Book Festival
July 4th Celebration
Civil War Demo' Encampment

Fall

Blues at Timbuctoo
Path Through History Weekend

Existing Facilities & Infrastructure













Project Timeline



PIM Comment Summary Sent to Attendees

April 2023



Visitor Survey & Ongoing Public Engagement

Spring - Fall 2023



Draft Scope

Public Comment

Final Scope

Fall 2023/Winter 2024



Prepare Draft UMP and DEIS

Fall 2023/Winter 2024



Public Meeting and Comment Period on Drafts

Spring/Summer 2024



Public Comment on Draft UMP Reviewed

Revisions Made to Draft as Appropriate

Spring/Summer 2024



Proposed Final Draft to APA ("First Reading"); Public Comment on **Compliance with SLMP**

"Second Reading" of Proposed Final Summer/Fall 2024



APA Resolution of SLMP Compliance

Resolution to DEC & OPRHP Commissioners

Fall/Winter 2024



Findings & **Adoption of UMP**

Early Winter 2025



Guidelines


- We are here to listen!
- All ideas and suggestions welcome.
- Questions to help define input are okay.

Reminders

• Raise your hand to speak:



- Introduce yourself when called upon.
- Please limit your comments to <u>no more</u> than 2 minutes to ensure everyone has an opportunity to speak.





We Want to Hear from You!

E-mail comments by Monday, March 13, 2023, to:

JohnBrownFarm.Plan@parks.ny.gov

Postmark written comments by Monday, March 13, 2023, to:

Paige Barnum, Senior Planner NYS OPRHP 625 Broadway, 2nd Floor Albany, New York 12238

