

Figure 1. Vicinity Rockefeller State Park Preserve Land Exchange Town of Mount Pleasant, Westchester County



Parks, Recreation and Historic Preservation

Map produced by NYSOPRHP GIS Bureau, August 06, 2015.

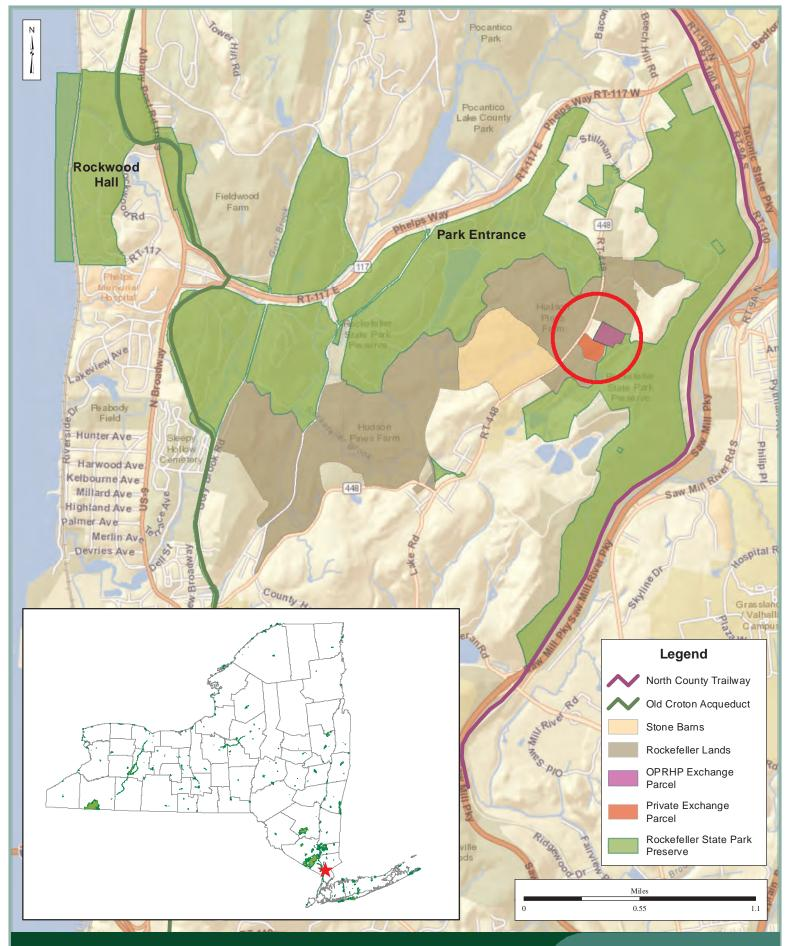


Fig 2. Location Rockefeller State Park Preserve Land Exchange Town of Mount Pleasant, Westchester County Map produced by NYSOPRHP GIS Bureau, August 06, 2015.



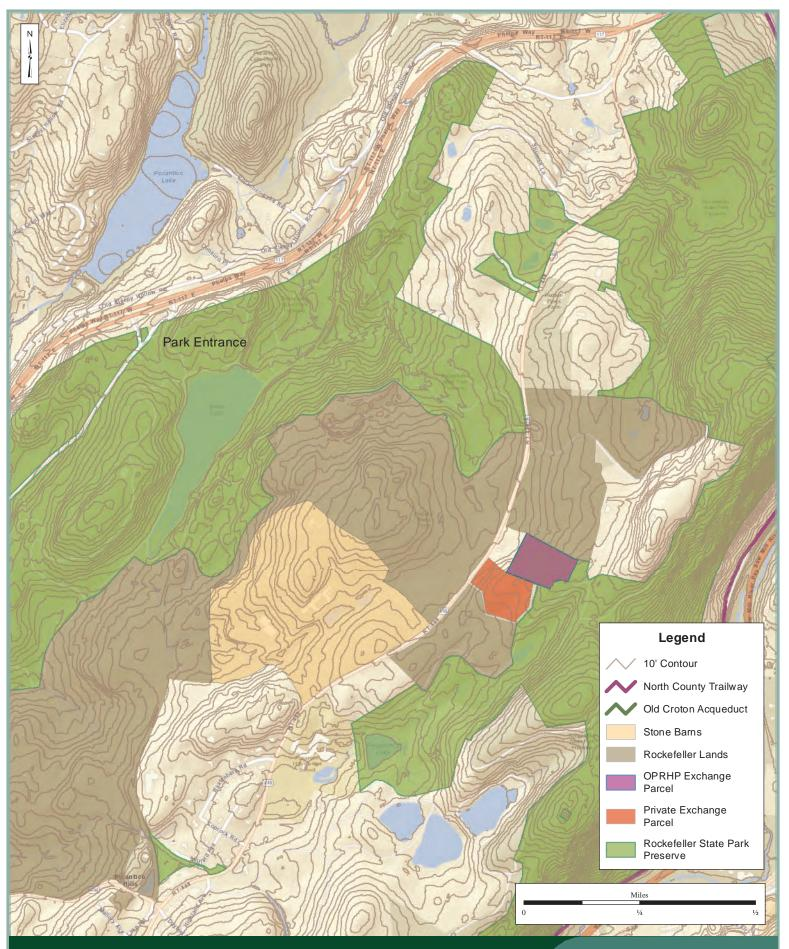


Figure 3. Topography Rockefeller State Park Preserve Land Exchange Town of Mount Pleasant, Westchester County Map produced by NYSOPRHP GIS Bureau, August 20, 2015.



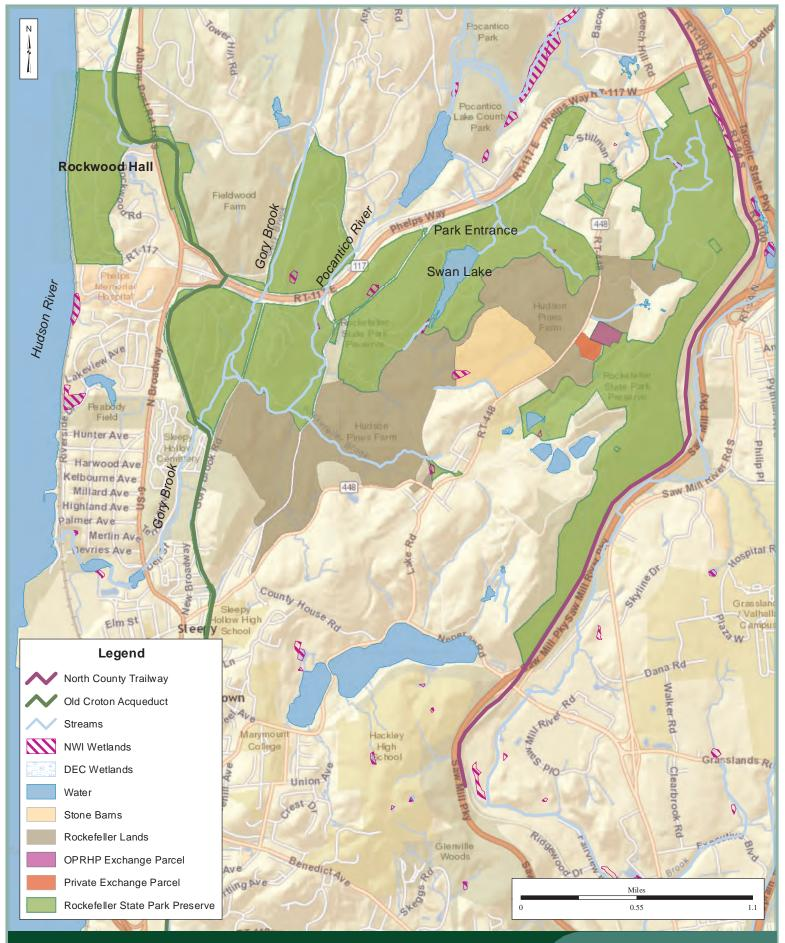
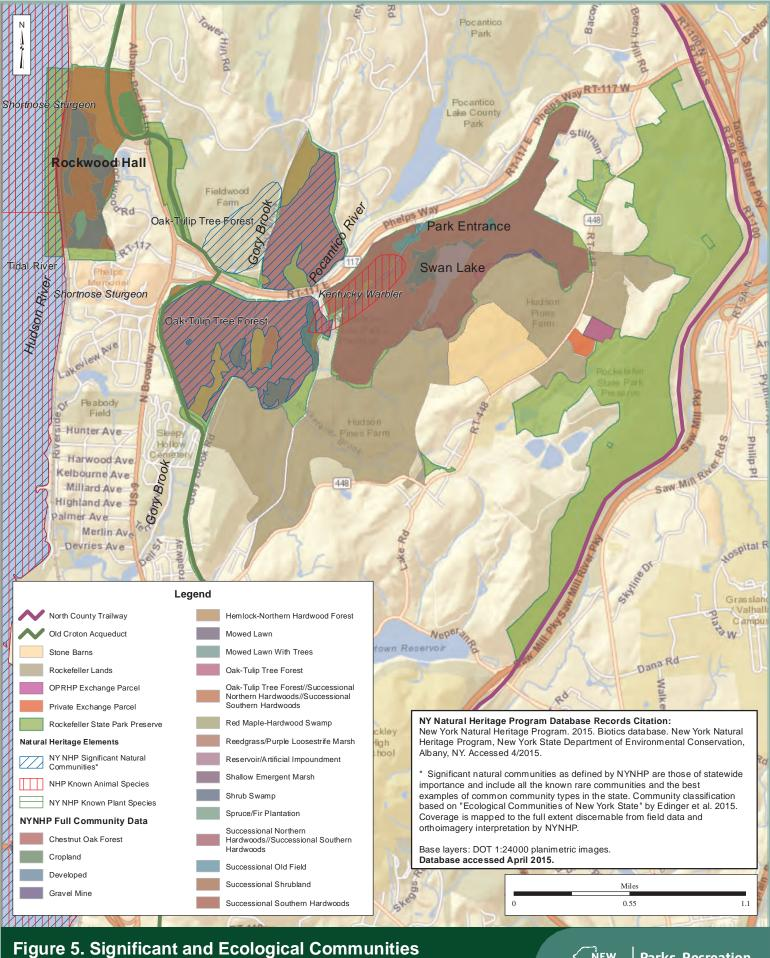


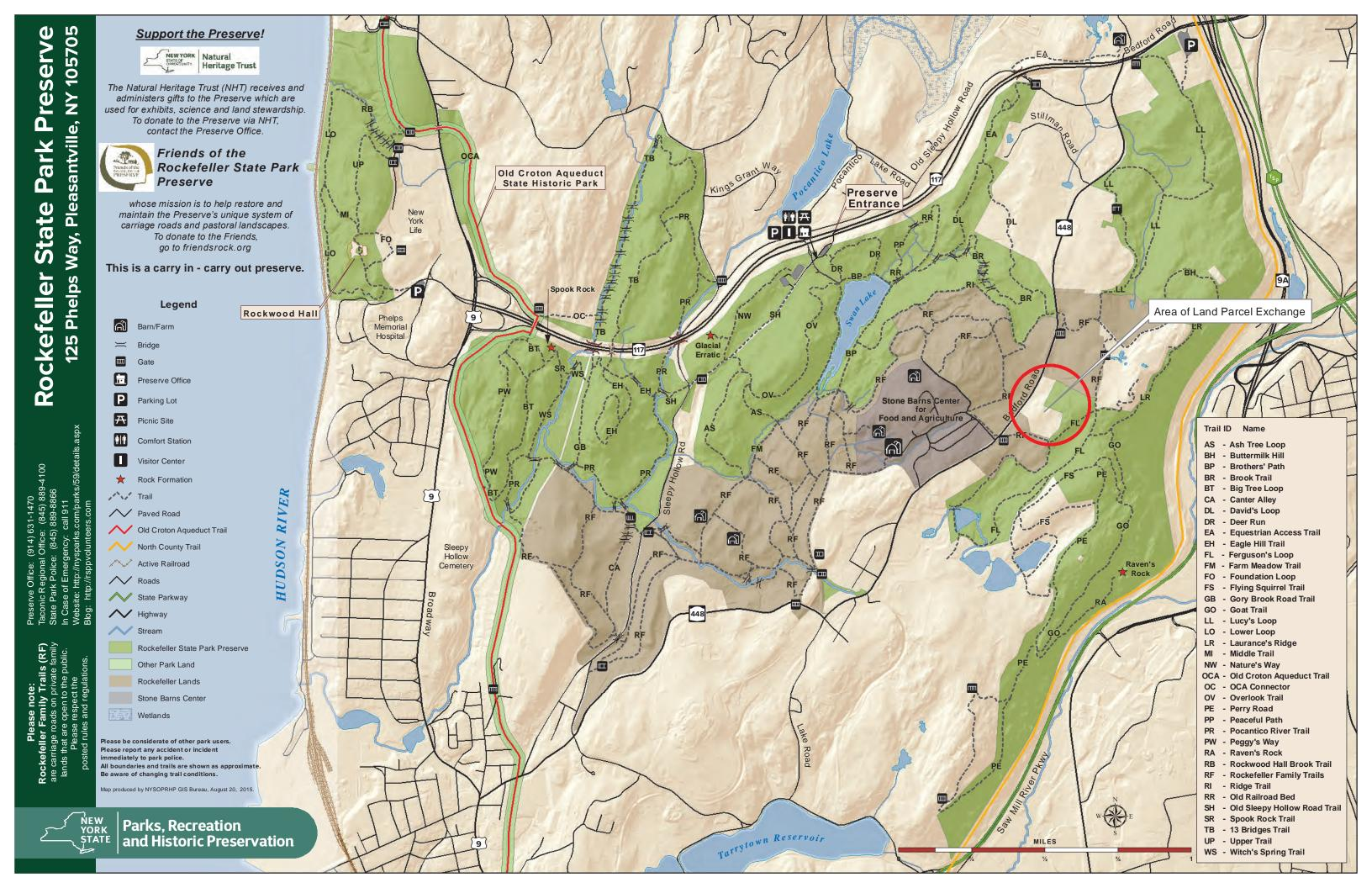
Figure 4. Water Resources and Wetlands Rockefeller State Park Preserve Land Exchange Town of Mount Pleasant, Westchester County Map produced by NYSOPRHP GIS Bureau, August 06, 2015.





Rockefeller State Park Preserve Land Exchange Town of Mount Pleasant, Westchester County Map produced by NYSOPRHP GIS Bureau, August 06, 2015.





Legend

Stone Barns Center

Rockefeller Lands - intended to be conveyed by David Rockefeller to the State of New York at a future date

OPRHP Exchange Parcel

- Private Exchange Parcel
- Historic Hudson Valley
- Rockefeller State Park Preserve

Figure 7. Lands Exchanged Rockefeller State Park Preserve Land Exchange Town of Mount Pleasant, Westchester County Map produced by NY SOPRHP GIS Bureau, April 01, 2016.

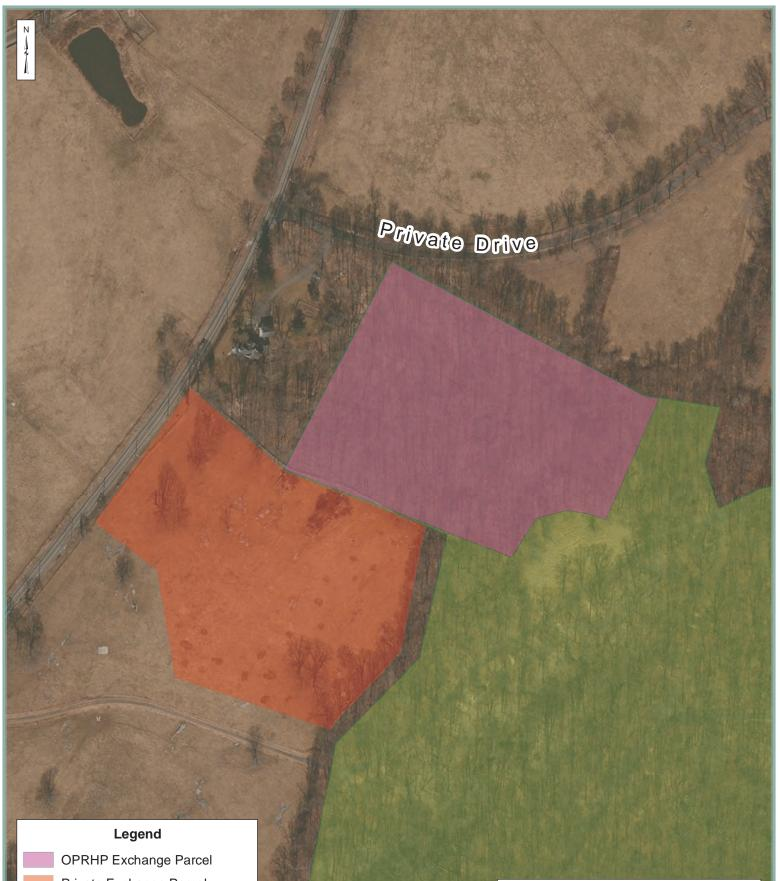


Miles

0.2

Parks, Recreation and Historic Preservation

0.4



Private Exchange Parcel Rockefeller State Park Preserve

Figure 8. Close-Up of Lands for Exchange Rockefeller State Park Preserve Land Exchange Town of Mount Pleasant, Westchester County Map produced by NYSOPRHP GIS Bureau, November 13, 2015.



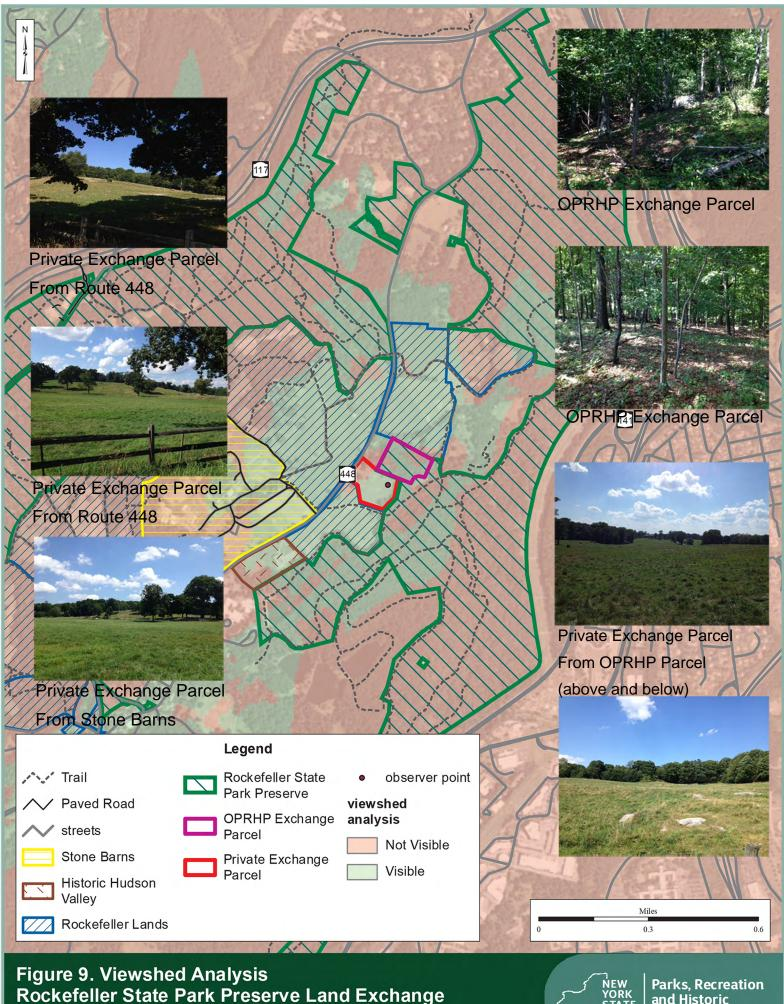
0

Miles

0.05

Parks, Recreation and Historic Preservation

0.1



Town of Mount Pleasant, Westchester County

Map produced by NYSOPRHP GIS Bureau, March 18, 2016.



and Historic Preservation