

Buildings

There are 28 buildings located throughout the park, many of these buildings were constructed in the 1950s and 1960s and need significant updates, improvements or replacements to meet the current demands of the park. Where feasible, the adaptive reuse of existing structures promotes sustainability and is a cost effective approach to providing visitor services. Below is a list of all existing structures within the park. See Figure 14 – Building Inventory Map.

Table 7 – Building Inventory

Table 7 – Building Inventory		
1	East Beach concession stand and restrooms	
2	Main concession stand	
3	West Pavilion and pubic restrooms	
4	Park Office/Bathhouse/Park Police Office - 1936	
5	Clubhouse/Pro-shop/café/bar	
6	Golf maintenance building and golf cart storage barn	
7	Golf maintenance facility "Blue Barn"	
8	Carriage house	
9	Driving range shed	
10	Golf course managers residence	
11	Field 5 building	
12	Toll building and toll plaza	
13	Park managers residence	
14	Park maintenance building	
15	Storage sheds	
16	East Orchard comfort station	
17	West Orchard comfort station	
18	Suffolk County Water Authority pump house/wells	
19	Green Course rain shelter	
20	Red Course rain shelter	
21	Pump house	
22	Pesticide storage shed	
23	Pesticide storage shed	
24	Park maintenance gas pump shed	
25	Golf maintenance gas pump shed	
26	Golf starters booth	
27	Life guard shack	
28	Field 5 storage shed	

Telephone

Telephone service is provided throughout the park. This system is comprised of both local utility owned and park-owned lines. Due to a lack of use, the telephone service provider has recently removed pay phones from the park. Cell phone service is available throughout portions of the park, while others areas do not have service. To improve cell phone service for staff, patrons and the local community, a cell phone tower is scheduled for construction in Parking Field 5.

Electric

Electric service is provided throughout the park by the Long Island Power Authority. For aesthetic and maintenance reasons, all electric lines in the park are buried.

Water Supplies

Potable water is supplied to the park by the Suffolk County Water Authority. The golf course irrigation system is supplied by two on site wells.

Waste Water and Sewerage Systems

All sanitary waste is treated by 15 subsurface treatment systems throughout the park. The park has a State Pollutant Discharge Elimination System (SPDES) Permit through DEC by which these systems are regulated. Many of the systems are original and have passed their life expectancy. The system at Field 3 was replaced in 2007 and the system at the West Concessions Building was replaced in 2011.

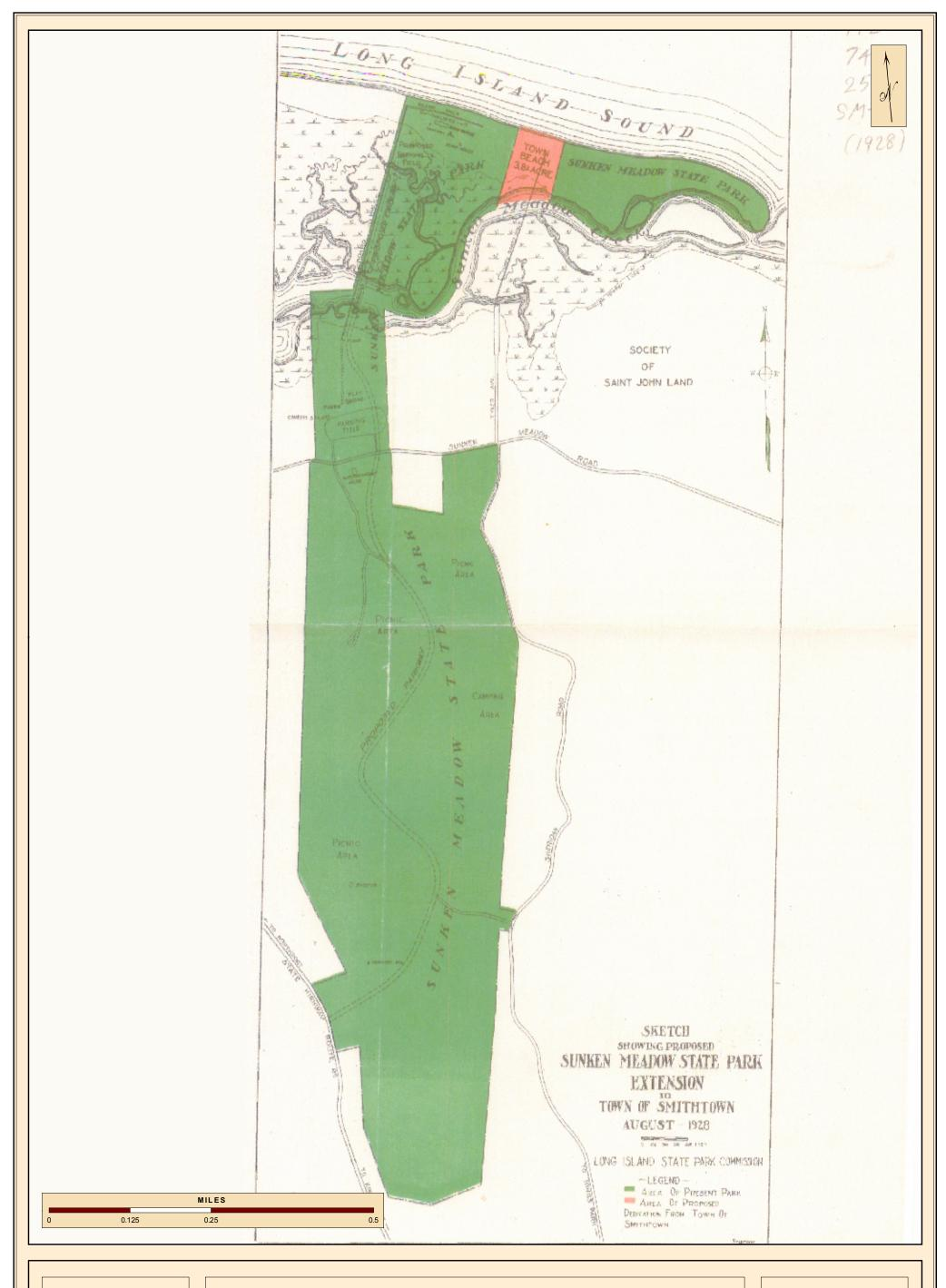
Table 5 - Septic Treatment Systems

Outfall No.	Location	Size (gallons)
001	Maintenance Area	2250
002	Toll Booths	1350
003	Parking Field 5	1620
004	Maintenance Area	300
005	Golf Course Maintenance	300
006	LI- 37	300
007	Parking Field 2	8550
008	Main Concession	2520
009	Parking Field 2	4050
010	Parking Field 4 West	9270
011	Parking Field 4 East	5130
012	Main Bathhouse	2880
013	Golf Clubhouse	1080
014	Golf Clubhouse	8460
015	Golf Course Maintenance	1350

Petroleum Storage

The park currently has 12 DEC regulated petroleum bulk storage tanks. The park is a permitted facility which currently meets all regulations. The maintenance area contains 2 underground 1,000 gallon gasoline tanks and 1 underground 1,000-gallon diesel tank. The golf course maintenance area contains one 1,000-gallon underground gasoline tank and one 500-gallon above ground diesel tank. The golf course also has two 275-gallon

diesel dike tanks used to fuel golf carts. The Main Concession and the Park Office each have a 1,000-gallon number 2 fuel oil tanks. The East Concession Building has one 2,000-gallon number 2 fuel oil tank. There are two additional number 2 fuel oil tanks, a 275-gallon tank at a Park Residence and a 500-gallon number 2 fuel oil tank at Parking Field 5.



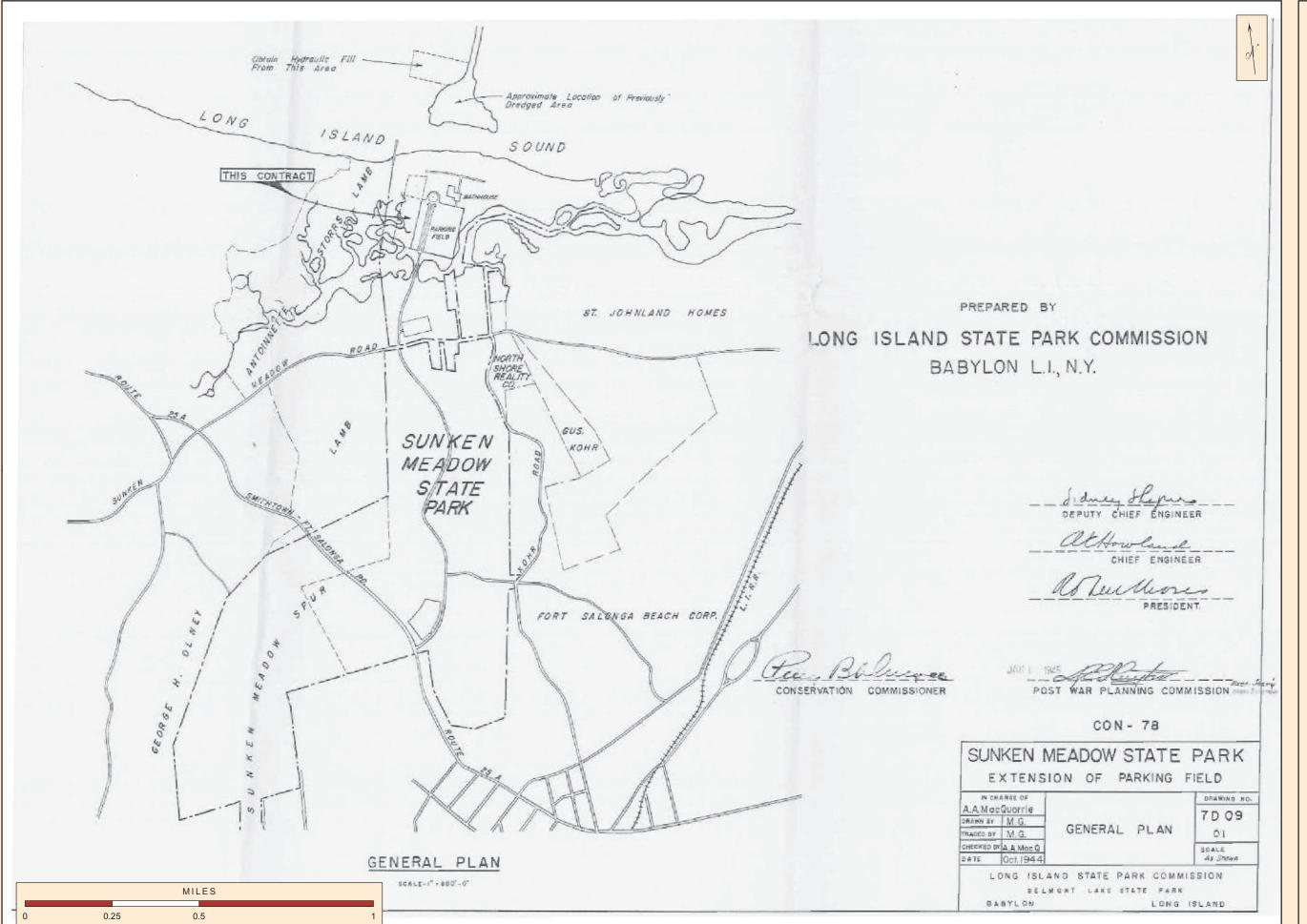


1928 Master Plan

Gov. Alfred E. Smith/ Sunken Meadow State Park

Master Plan

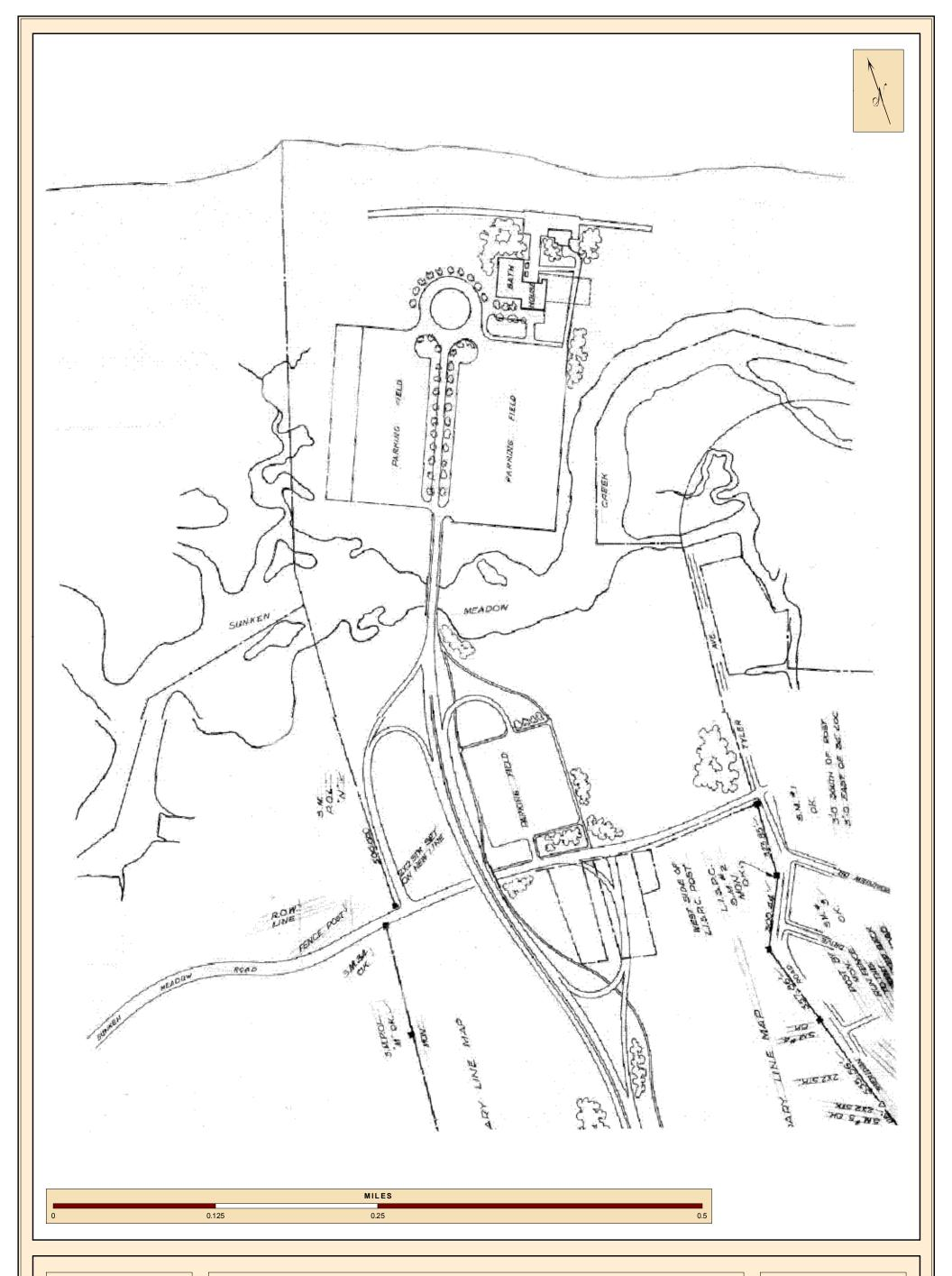
Appendix I



1944 Development Plan Governor Alfred E. Smith/ Sunken Meadow State Park

Appendix J

Gov. Affred E. Smith/ Sunken Meadow State Park



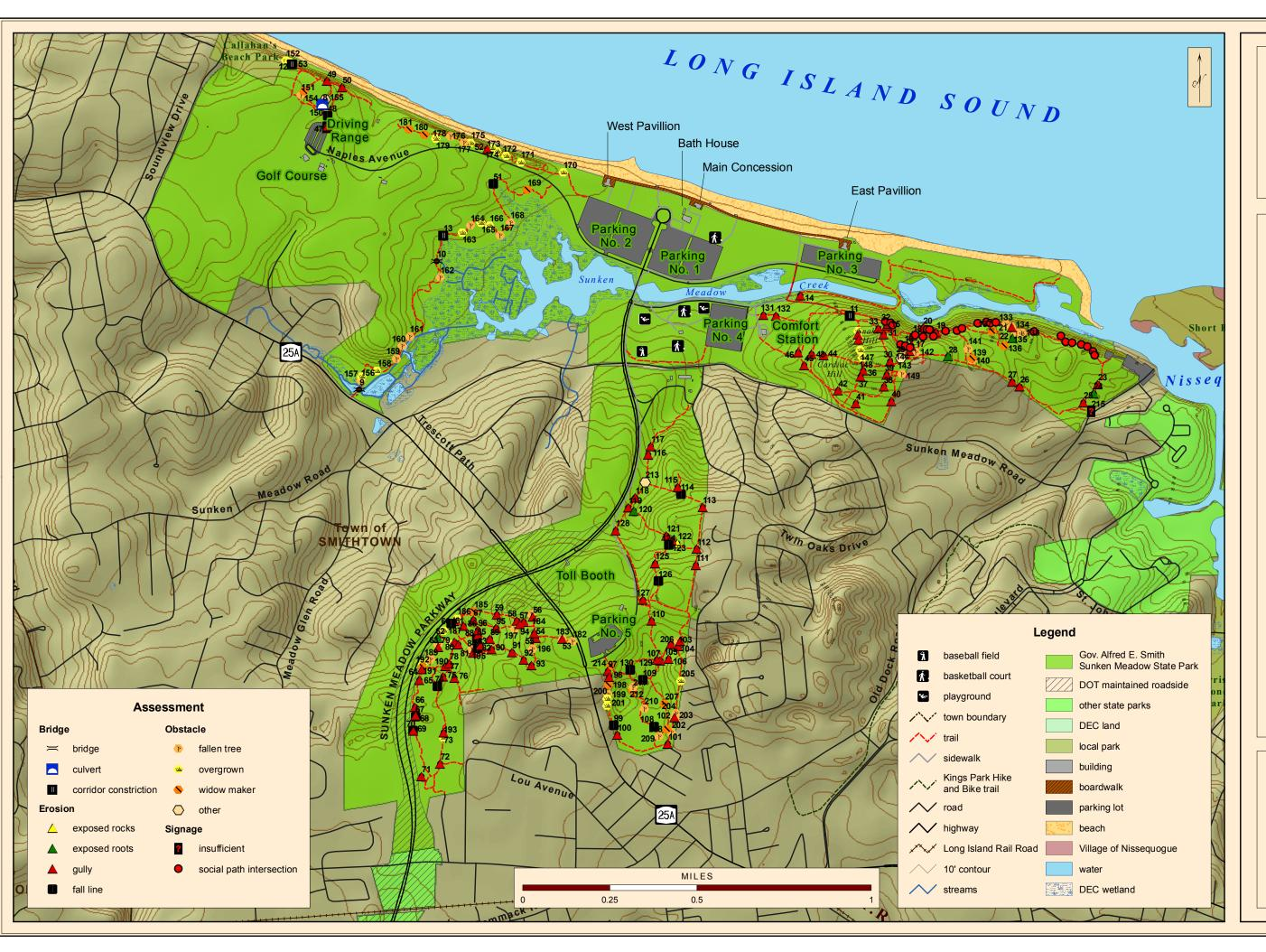


Parkway Development Plan (ca. 1950)

Gov. Alfred E. Smith/ Sunken Meadow State Park

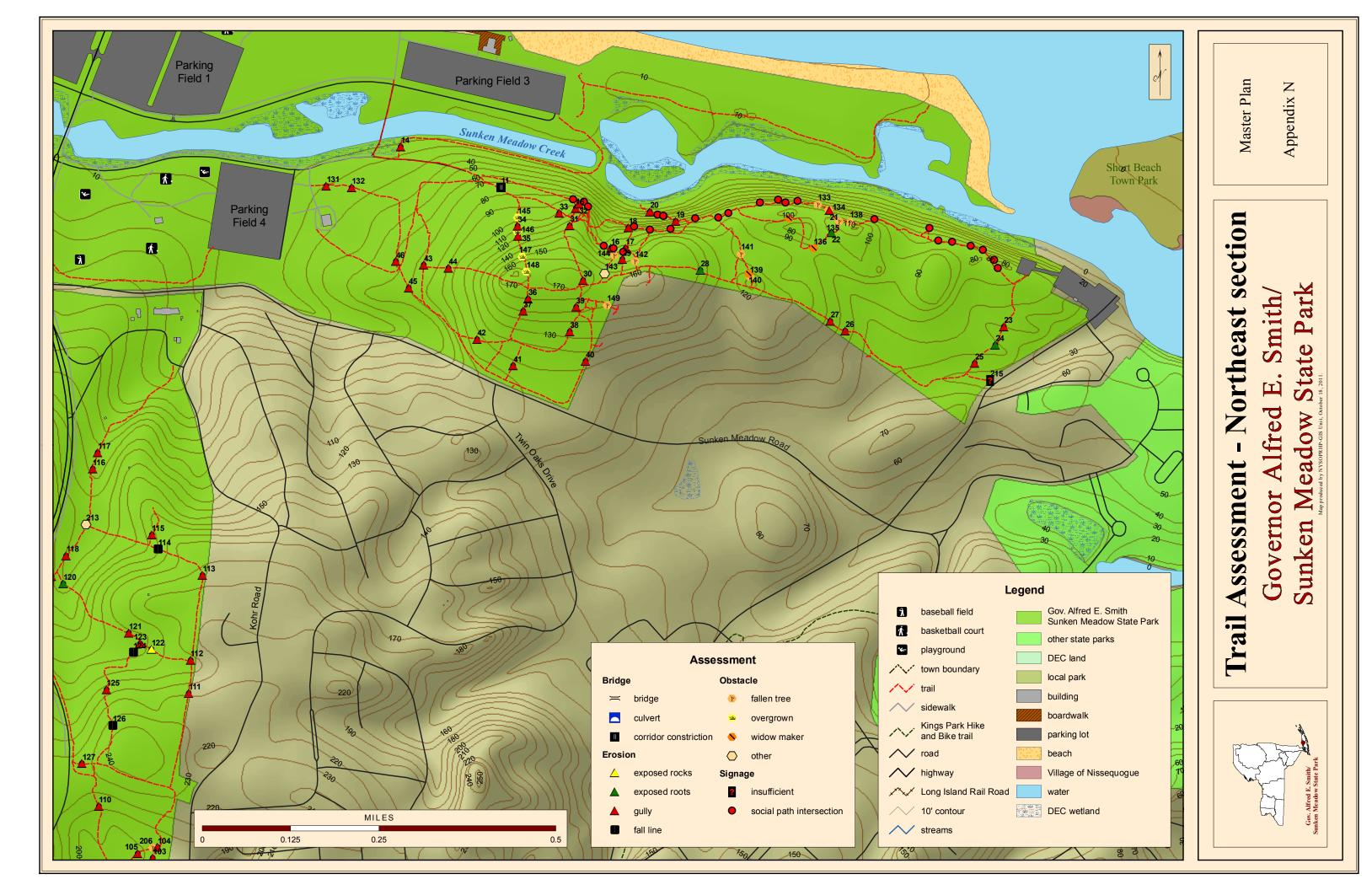
Master Plan

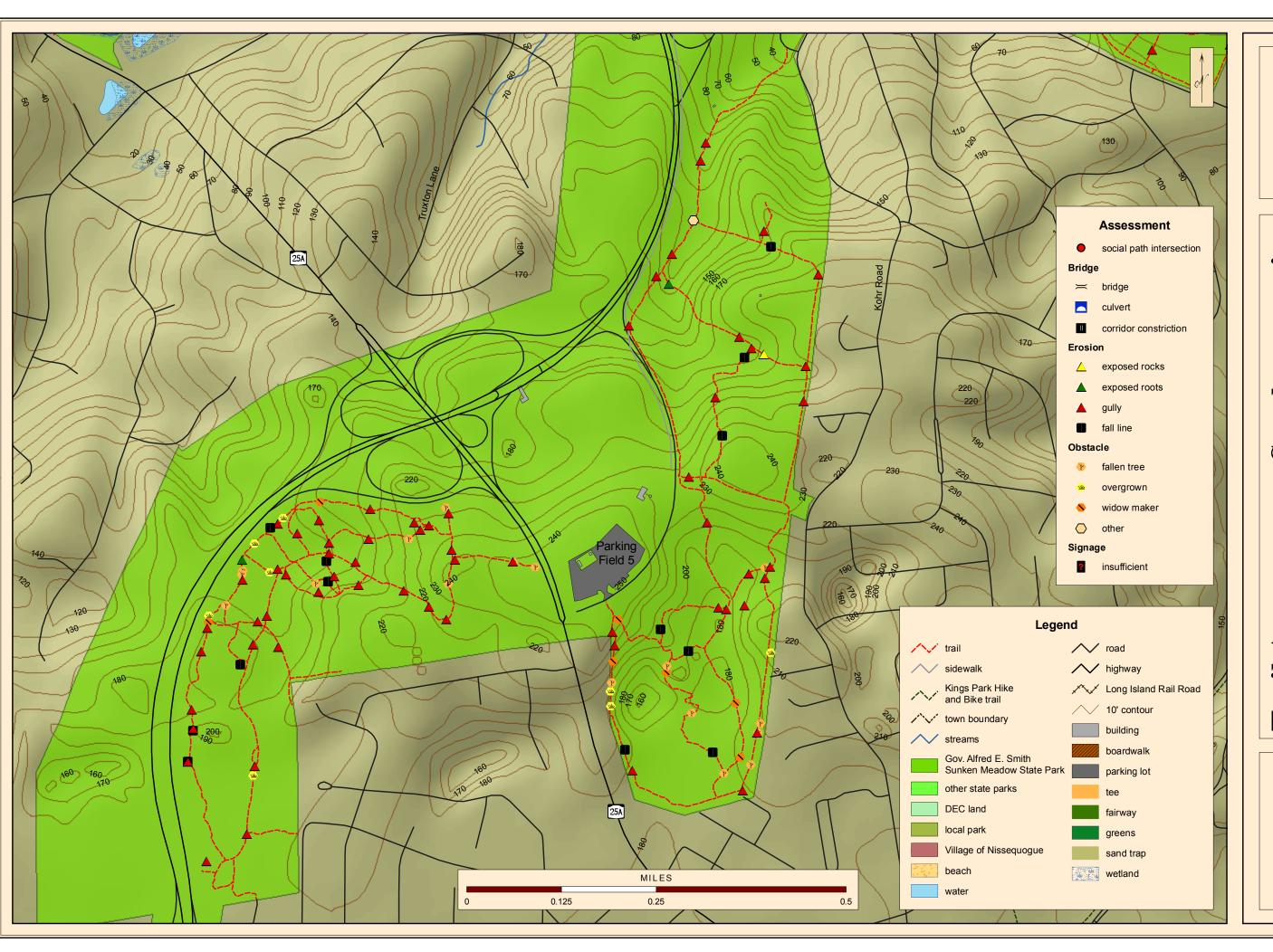
Appendix K



Trail Assessment Summary
Governor Alfred E. Smith/
Sunken Meadow State Park







Southern section Smith/ 口 Alfred Governor

Master Plan

Appendix O

ark tate eadow Assessment Sunken Trail