

Figure 4.4. Southern portion of RMP North APE.



Figure 4.5. Middle portion of RMP North APE.




Figure 4.6. Northern portion of RMP North APE.

4.4 STATE/NATIONAL REGISTER LISTED PROPERTIES



Photograph 4.8. Niagara Falls Public Library at 1022 Main Street, facing west (Panamerican 2014).



Photograph 4.9. Old Customs House at 2245 Whirlpool Street, facing northeast (Panamerican 2014).



Photograph 4.10. Chilton Avenue-Orchard Parkway Historic District from east end of Orchard Parkway, facing west (Panamerican 2014).



Photograph 4.11. Chilton Avenue-Orchard Parkway Historic District from 638 Orchard Parkway, facing east (Panamerican 2014).




Photograph 4.12. Chilton Avenue-Orchard Parkway Historic District from 638 Orchard Parkway, facing west toward Whirlpool Street (*Panamerican 2014*).



Photograph 4.13. Chilton Avenue-Orchard Parkway Historic District, intersection of Whirlpool Street and Orchard Parkway, facing east (Panamerican 2014).



Photograph 4.14. Chilton Avenue-Orchard Parkway Historic District, intersection of Chilton Avenue and Whirlpool Street, facing east-southeast (*Panamerican 2014*).



Photograph 4.15. Chilton Avenue-Orchard Parkway Historic from opposite 699 Chilton Avenue, facing west-northwest (*Panamerican 2014*).



Photograph 4.15a. West side of Park Place, Park Place Historic District, facing north (Panamerican 2014).



Photograph 4.15b. East side of Park Place Park Place Historic District, facing north (Panamerican 2014).



Photograph 4.15c. East side of Fourth Street, Park Place Historic District, facing southeast (Panamerican 2014).



Photograph 4.15d. West side of Fourth Street, Park Place Historic District, facing southeast (Panamerican 2014).



Photograph 4.15e. Cedar Avenue, Park Place Historic District, facing west (Panamerican 2014).



Photograph 4.15f. North side of Cedar Avenue, Park Place Historic District, facing northeast (Panamerican 2014).

4.5 STATE/NATIONAL REGISTER ELIGIBLE PROPERTIES

Street No.		Street Name	Property Name	USN	Other
637		Ashland Avenue	Residence	06340.000990	Inventory 2005 NF HRS
649		Ashland Avenue	Residence	06340.000990	2005 NF HRS
670		Ashland Avenue	Residence	06340.000992	2005 NF HRS
675		Ashland Avenue	Residence	06340.000993	2005 NF HRS
676		Ashland Avenue	Residence	06340.000994	2005 NF HRS
701		Ashland Avenue	Residence	06340.000995	2005 NF HRS
720		Ashland Avenue	Temple Bethel	06340.000998	2005 NF HRS
408		Elmwood Avenue	Residence	06340.001098	2005 NF HRS
608		Elmwood Avenue	Residence	06340.001099	2005 NF HRS
611		Elmwood Avenue (N.B. #609 in CRIS)	Simon Larke House, architect	06340.000110	2005 NF HRS
615	17	Elmwood Avenue	Residence	06340.001101	2005 NF HRS
621		Elmwood Avenue	Residence	06340.001102	2005 NF HRS
628		Elmwood Avenue	Residence	06340.001103	2005 NF HRS
642		Elmwood Avenue	Residence	06340.001105	2005 NF HRS
652		Elmwood Avenue	Residence	06340.001107	2005 NF HRS
221		Ferry Avenue	Telephone Exchange Building (468 3rd Street) Telephone Exchange Building (468 3rd Street). * N.B. 211 Ferry Ave [06340.000729] in CRIS as Eligible. Doesn't exist - possible error in database.	06340.000111/ 06340.000729	2005 NF HRS
223		Ferry Avenue	Commercial (476 Third Street)	06340.001947	2005 NF HRS
530		Main Street	Sagamore Apartments	06340.001136	2005 NF HRS
550	52	Main Street	Cannon Block	06340.001137	2005 NF HRS
700		Main Street	Arthur Schoellkopf Estate Stone Fence at Park Place	06340.001141	2005 NF HRS
742		Main Street	Davy Home	06340.000044	2005 NF HRS
760		Main Street	Commercial	06340.001145	2005 NF HRS
1220		Main Street	Commercial	06340.001151	2005 NF HRS
1302	1300	Main Street	E.A. Kinsey Auto Company	06340.001154	2005 NF HRS
1932		Main Street	Commercial building, 1932	06340.001617	2005 NF HRS
		Second Street	Second Street Bridge	06340.000750	2005 NF HRS
467		Second Street	Residence	06340.000749	2005 NF HRS
318		Spruce Avenue	W.R. Ralston Co.	06340.001310	2005 NF HRS
361		Spruce Avenue	Mrs. Catherine O'Donnell House	06340.001311	2005 NF HRS

Table 4-5. State/National Register Eligible Properties in the Study Area.									
Street No.		Street Name	Property Name	USN	Other Inventory				
370	368	Spruce Avenue	Residence	06340.001312	2005 NF HRS				
372		Spruce Avenue	Joseph J. Mechan House	06340.001313	2005 NF HRS				
377		Spruce Avenue	Residence	06340.001314	2005 NF HRS				
378		Spruce Avenue	Residence	06340.001315	2005 NF HRS				
390		Spruce Avenue	Residence	06340.001316	2005 NF HRS				
598	600	Spruce Avenue	Residence	06340.001317	2005 NF HRS				
562		Third Street	Wentz/ Phillpot Apartments	06340.000752	2005 NF HRS				
603		Third Street	Residence	06340.000753	2005 NF HRS				
609		Third Street	Residence	06340.000754	2005 NF HRS				
611		Third Street	Residence	06340.000755	2005 NF HRS				
723		Third Street	Hotel Mayle/ Park Place Apartments	06340.000756	2005 NF HRS				
		Whirlpool Street	Michigan Central Railroad Bridge	06340.000231					
2250		Whirlpool Street	Whirlpool Rapids Bridge	06340.000230					



Photograph 4.16. Residence at 637 Ashland Avenue, facing south (Panamerican 2015).



Photograph 4.16a. Residence at 670 Ashland Avenue, facing south (Google 2015).



Photograph 4.17. Residence (vacant) at 670 Ashland Avenue, facing northwest (Panamerican 2015).



Photograph 4.18. Residence at 675 Ashland Avenue, facing southwest (*Panamerican 2015*).



Photograph 4.19. Residence at 701 Ashland Avenue, facing southwest (Panamerican 2015).



Photograph 4.20. Temple Bethel at 720 Ashland Avenue, facing northeast (Panamerican 2015).



Photograph 4.21. Residence at 408 Elmwood Avenue, facing north (Panamerican 2014).



Photograph 4.22. Residence at 608 Elmwood Avenue, facing northwest (Panamerican 2015).



Photograph 4.23. Residence at 611 (609) Elmwood Avenue, facing southwest. Note, listed in CRIS as 619 Elmwood (*Panamerican 2015*).



Photograph 4.24. Residence at 615-17 Elmwood Avenue, facing south (Panamerican 2015).



Photograph 4.25. Residence at 621 Elmwood Avenue, facing south (Panamerican 2015).



Photograph 4.26. Residence at 628-30 Elmwood Avenue, facing northwest (Panamerican 2015).



Photograph 4.27. Residence at 642-44 Elmwood Avenue, facing northeast (Panamerican 2015).



Photograph 4.28. Residence at 652 Elmwood Avenue, facing north (*Panamerican 2015*).



Photograph 4.29. Former telephone exchange building at 211 Ferry Avenue, facing south (*Panamerican 2015*).



Photograph 4.30. Commercial building at 223 Ferry Avenue (476 Third Street), facing southeast (Panamerican 2015).



Photograph 4.31. Sagamore Apartments at 530 Main Street, facing northwest (Panamerican 2015).



Photograph 4.32. Cannon Block at 550 Main Street, facing northwest (Panamerican 2014).



Photograph 4.33. Davy Home at 742 Main Street, facing west (Panamerican 2014).



Photograph 4.34. 760 Main Street, facing west (Panamerican 2014).




Photograph 4.35. Commercial building (1948) at 1220 Main Street, facing west (*Panamerican 2014*).




Photograph 4.36. E.A. Kinsey Auto Co. Building at 1300-02 Main Street, facing northwest (*Panamerican 2014*).



Photograph 4.37. Art Deco commercial building at 1932 Main Street, facing southwest (Panamerican 2014).



Photograph 4.38. Second Street Bridge, Second Street, facing south (Panamerican 2015).



Photograph 4.39. 467 Second Street, facing northeast (Panamerican 2015).



Photograph 4.40. Whirlpool Street frontage of 318 Spruce Avenue, facing east (Panamerican 2014).



Photograph 4.41. Residence at 361 Spruce Avenue, facing southwest (Panamerican 2015).



Photograph 4.41a. Residence at 370 (368) Spruce Avenue, facing northwest (Panamerican 2015).



Photograph 4.42. Residence at 372 Spruce Avenue, facing north (Panamerican 2015).



Photograph 4.43. Residence at 377 Spruce Avenue, facing south (Panamerican 2015).



Photograph 4.44. Residence at 378 Spruce Avenue, facing northwest (Panamerican 2015).



Photograph 4.45. Residence at 390 Spruce Avenue, facing north (Panamerican 2015).



Photograph 4.46. Residence at 598-600 Spruce Avenue, facing northeast (Panamerican 2015).



Photograph 4.47. Residence at 562 Third Street, facing northwest (Panamerican 2015).




Photograph 4.48. Residence at 603 Third Street, facing northeast (Panamerican 2015).



Photograph 4.49. Residence at 609 Third Street, facing northeast (Panamerican 2015).



Photograph 4.50. Residence at 611 Third Street, facing northeast (Panamerican 2015).



Photograph 4.51. Hotel Mayle/Park Place Apartments at 723 Third Street, facing east (Panamerican 2014).



Photograph 4.52. Michigan Central Railway (1925; BIN 7090240) over Whirlpool Street, facing north (Panamerican 2014).



Photograph 4.53. Canadian Pacific Railway Bridge (Whirlpool Rapids Bridge) over Whirlpool Street, facing north (Panamerican 2014).



Photograph 4.54. U.S. Customs & Immigration (WHL LPOE Border Inspection), Whirlpool Street, facing west (Panamerican 2014).

4.6 PHOTOGRAPHS OF NON-RECOMMENDED BUILDINGS



Photograph 4.55. 604 Chasm Avenue, facing northeast (Panamerican 2014).



Photograph 4.56. 605 Chasm Avenue, facing southeast (Panamerican 2014).



Photograph 4.57. 610 Chasm Avenue, facing northwest (Panamerican 2014).





Photograph 4.59. 608 Chestnut Avenue, facing north (Panamerican 2014).



Photograph 4.60. 612 Chestnut Avenue, facing northwest (Panamerican 2014).



Photograph 4.61. 613 Chestnut Avenue, facing southwest (Panamerican 2014).



Photograph 4.62. 615 Chestnut Avenue, facing south (Panamerican 2014).



Photograph 4.63. 621 Chestnut Avenue, facing south (Panamerican 2014).



Photograph 4.64. 622 Chestnut Avenue, facing north-northwest (Panamerican 2014).



Photograph 4.65. 622½ Chestnut Avenue, facing west (Panamerican 2014).



Photograph 4.66. 623 Chestnut Avenue, facing south-southwest (Panamerican 2014).



Photograph 4.67. 628 Chestnut Avenue, facing northwest (Panamerican 2014).



Photograph 4.68. 813 Cleveland Avenue, facing southwest (Panamerican 2014).



Photograph 4.69. 710 Division Avenue, facing northeast (Panamerican 2014).



Photograph 4.70. 712 Division Avenue, facing north (Panamerican 2014).



Photograph 4.71. 724 Division Avenue, facing north-northwest (Panamerican 2014).



Photograph 4.72. 726 Division Avenue, facing north (Panamerican 2014).



Photograph 4.73. 811 Division Avenue, facing southwest (Panamerican 2014).



Photograph 4.74. 811 Division Avenue, facing northwest (Panamerican 2014).



Photograph 4.75. 814 Division Avenue, facing northeast (Panamerican 2014).



Photograph 4.76. 1404 Eighth Street, facing west (Panamerican 2014).



Photograph 4.77. 1408 Eighth Street, facing southwest (Panamerican 2014).



Photograph 4.78. 1409 Eighth Street, facing east (Panamerican 2014).



Photograph 4.79. 1411-13 Eighth Street, facing southeast (Panamerican 2014).



Photograph 4.80. 1420 Eighth Street, facing southwest (Panamerican 2014).



Photograph 4.81. 1422 Eighth Street, facing northwest (Panamerican 2014).



Photograph 4.82. 1422 Eighth Street, facing south (Panamerican 2014).



Photograph 4.83. 1503 Eighth Street, facing northeast (Panamerican 2014).



Photograph 4.84. 1507 Eighth Street, facing east (Panamerican 2014).



Photograph 4.85. 1509 Eighth Street (vacant), facing northeast (Panamerican 2014).



Photograph 4.86. 1606 Eighth Street, facing northwest (Panamerican 2014).



Photograph 4.87. 1610-12 Eighth Street, facing northwest (Panamerican 2014).



Photograph 4.88. 1622 Eighth Street, facing southwest (Panamerican 2014).



Photograph 4.89. 1628 Eighth Street, facing west (Panamerican 2014).



Photograph 4.90. 1628A Eighth Street, facing south (Panamerican 2014).



Photograph 4.91. 1634 Eighth Street, facing west (Panamerican 2014).



Photograph 4.92. 1636 Eighth Street, facing west-northwest (Panamerican 2014).



Photograph 4.93. 1640 Eighth Street, facing west-northwest (Panamerican 2015).



Photograph 4.94. 2808 Lewiston Road, facing west (Panamerican 2014).



Photograph 4.95. 2816 Lewiston Road, facing southwest (Panamerican 2014).




Photograph 4.96. 2834 Lewiston Road, facing west (Panamerican 2014).



Photograph 4.97. 2836 Lewiston Road, facing west-southwest (Panamerican 2014).



Photograph 4.98. 2836A Lewiston Road, facing west (Panamerican 2014).



Photograph 4.99. 2848 Lewiston Road, facing west (Panamerican 2014).



Photograph 4.100. 812 Lincoln Place, facing northwest (Panamerican 2014).



Photograph 4.101. 818 Lincoln Place, facing northwest (Panamerican 2014).



Photograph 4.102. 819 Lincoln Place, facing southwest (Panamerican 2014).



Photograph 4.103. 824 Lincoln Place, facing northwest (Panamerican 2014).



Photograph 4.104. 833 Lincoln Place, facing southeast (Panamerican 2014).



Photograph 4.105. 714 Linwood Avenue, facing north (Panamerican 2014).



Photograph 4.106. 716 Linwood Avenue, facing northwest (Panamerican 2014).



Photograph 4.107. 716A Linwood Avenue, facing southwest (Panamerican 2014).



Photograph 4.108. 717 Linwood Avenue, facing southwest (Panamerican 2014).



Photograph 4.109. 726 Linwood Avenue, facing northeast (Panamerican 2014).



Photograph 4.110. 801 Linwood Avenue, facing south (Panamerican 2014).



Photograph 4.111. 801 Linwood Avenue, facing southeast (Panamerican 2014).



Photograph 4.112. 827 Linwood Avenue, facing southwest (Panamerican 2014).



Photograph 4.113. 829 Linwood Avenue, facing south (Panamerican 2014).



Photograph 4.114. 831 Linwood Avenue, facing southeast (Panamerican 2014).



Photograph 4.115. 454 Main Street, facing northwest (Panamerican 2015).



Photograph 4.116. 465 Main Street, facing northwest (Panamerican 2015).



Photograph 4.117. Paul A. Schoellkopf House at 730 Main Street, facing southwest (Panamerican 2015).



Photograph 4.118. Paul A. Schoellkopf House at 730 Main Street, facing southwest (*Panamerican 2015*).



Photograph 4.119. 1408 Main Street, facing west-northwest (Panamerican 2014).



Photograph 4.120. 1410 Main Street, facing west (Google Earth 2015).



Photograph 4.121. 1414 Main Street, facing southwest (Panamerican 2014).



Photograph 4.122. 1514 Main Street, facing west-northwest (Panamerican 2014).



Photograph 4.123. 1522 Main Street, facing west-northwest (Panamerican 2014).



Photograph 4.124. 1606 Main Street, facing west-northwest (Panamerican 2014).



Photograph 4.125. 1610 Main Street, facing west (Panamerican 2014).



Photograph 4.126. 1614 Main Street, facing west (Panamerican 2014).



Photograph 4.127. 1632 Main Street, facing southwest (Panamerican 2014).



Photograph 4.128. 1700 Main Street, facing southwest (Panamerican 2014).



Photograph 4.129. 1808-10 Main Street, facing west (Panamerican 2014).



Photograph 4.130. 1812 Main Street, facing west (Panamerican 2014).



Photograph 4.131. 1818 Main Street, facing west (Panamerican 2014).



Photograph 4.132. 1820-24 Main Street, facing west (Panamerican 2014).



Photograph 4.133. 1902 Main Street, facing northwest (Panamerican 2014).



Photograph 4.134. 1908 Main Street, facing west (Panamerican 2014).



Photograph 4.135. Railroad bridge over Main Street, at North Ave, facing north (Panamerican 2014).



Photograph 4.136. 2648 Main Street, facing west-northwest (Panamerican 2014).



Photograph 4.137. 2650 Main Street, facing west-northwest (Panamerican 2014).



Photograph 4.138. 2658 Main Street, facing west (Panamerican 2014).



Photograph 4.139. 2726 Main Street, facing west-southwest (Panamerican 2014).



Photograph 4.140. 2772 Main Street, facing northwest (Panamerican 2014).



Photograph 4.141. 810 Niagara Avenue, facing north (Panamerican 2014).



Photograph 4.142. 26 Niagara Street, facing northwest (Panamerican 2015).



Photograph 4.143. 733 Pierce Avenue, facing southwest (Panamerican 2015).



Photograph 4.144. 2655 Spring Street, facing northeast (Panamerican 2014).



Photograph 4.145. 2657 Spring Street, facing northeast (Panamerican 2014).



Photograph 4.146. 2659 Spring Street, facing northeast (Panamerican 2014).



Photograph 4.147. 2661 Spring Street, facing east-southeast (Panamerican 2014).



Photograph 4.148. 2665 Spring Street, facing southeast (Panamerican 2014).



Photograph 4.149. 2672 Spring Street, facing southwest (Panamerican 2014).



Photograph 4.150. 2675 Spring Street, facing southeast (Panamerican 2014).




Photograph 4.151. 2679 Spring Street, facing northeast (Panamerican 2014).



Photograph 4.152. 2681 Spring Street, facing southeast (Panamerican 2014).



Photograph 4.153. 1919 Whirlpool Street, facing north-northeast (Panamerican 2014).




Photograph 4.154. Utility building on west side of Whirlpool Street, north of Cleveland Avenue, facing west (*Panamerican 2014*).



Photograph 4.155. 2315 Whirlpool Street, facing northeast (Panamerican 2014).



Photograph 4.156. 2600 Whirlpool Street, facing southeast (Panamerican 2014).



Photograph 4.157. North side of 2600 Whirlpool Street, facing southeast (Panamerican 2014).



Photograph 4.158. Southeast entrance on Main Street, 2600 Whirlpool Street, facing southeast (*Panamerican 2014*).



Photograph 4.159. NYS OPRHP Whirlpool Region at 2630 Whirlpool Street, facing northwest (*Panamerican 2014*).



Photograph 4.160. 2641 Whirlpool Street, facing northeast (Panamerican 2014).



Photograph 4.161. 2647 Whirlpool Street, facing east (Panamerican 2014).



Photograph 4.162. 2649 Whirlpool Street, facing east (Panamerican 2014).



Photograph 4.163. 2651 Whirlpool Street, facing east (Panamerican 2014).



Photograph 4.164. 2655 Whirlpool Street, facing east (Panamerican 2014).



Photograph 4.165. 2659 Whirlpool Street, facing east (Panamerican 2014).



Photograph 4.166. 2661 Whirlpool Street, facing east (Panamerican 2014).



Photograph 4.167. 2663 Whirlpool Street, facing east (Panamerican 2014).



Photograph 4.168. 2667 Whirlpool Street, facing east (Panamerican 2014).



Photograph 4.169. 2671 Whirlpool Street, facing east (Panamerican 2014).



Photograph 4.170. 2673 Whirlpool Street, facing east (Panamerican 2014).



Photograph 4.171. 2675 Whirlpool Street, facing east (Panamerican 2014).



Photograph 4.172. 2681 Whirlpool Street, facing east (Panamerican 2014).



Photograph 4.173. 2683 Whirlpool Street, facing northeast (Panamerican 2014).



Photograph 4.174. 2685 Whirlpool Street, facing east (Panamerican 2014).



Photograph 4.175. 2813 Whirlpool Street, facing east (Panamerican 2014).



Photograph 4.176. 2815 Whirlpool Street, facing east (Panamerican 2014).



Photograph 4.177. 2819 Whirlpool Street, facing northeast (Panamerican 2014).



Photograph 4.178. 2821 Whirlpool Street, facing east (Panamerican 2014).



Photograph 4.179. 2833 Whirlpool Street, facing northeast (Panamerican 2014).



Photograph 4.180. 2909 Whirlpool Street, facing east (Panamerican 2014).



Photograph 4.181. 2915 Whirlpool Street, facing east (Panamerican 2014).



Photograph 4.182. 2921 Whirlpool Street, facing east (Panamerican 2014).



Photograph 4.183. 711 Willow Street, facing southeast (Panamerican 2014).



Photograph 4.184. 713 Willow Street, facing south (Panamerican 2014).



Photograph 4.185. 715 Willow Street, facing south (Panamerican 2014).



Photograph 4.186. 717 Willow Street, facing south (Panamerican 2014).



Photograph 4.187. 721 Willow Street, facing southeast (Panamerican 2014).



Photograph 4.188. 729 Willow Street, facing southwest (Panamerican 2014).



Photograph 4.189. 735 Willow Street, facing southeast (Panamerican 2014).



Photograph 4.190. 807 Willow Street, facing south (Panamerican 2014).



Photograph 4.191. 808 Willow Street, facing northeast (Panamerican 2014).



Photograph 4.192. 810 Willow Street, facing north (Panamerican 2014).



Photograph 4.193. 814 Willow Street, facing northwest (Panamerican 2014).



Photograph 4.194. 815 Willow Street, facing southwest (Panamerican 2014).



Photograph 4.195. 819 Willow Street, facing south (Panamerican 2014).



Photograph 4.196. 819 Willow Street, facing southwest (Panamerican 2014).



Photograph 4.197. 820 Willow Street, facing northwest (Panamerican 2014).



Photograph 4.198. 825 Willow Street, facing southwest (Panamerican 2014).

5.0 Summary and Recommendations

5.1 ARCHAEOLOGICAL RESOURCES

There are a number of known sites within or adjacent to the APE as well as several areas that are sensitive for the presence of historic period archaeological deposits (see Figure 3.1 and 3.2).

5.2 ARCHITECTURAL RESOURCES

The Phase 1A survey identified 414 architectural resources in the study area. The breakdown of resources in the Project study area includes the following: 399 buildings (inclusive of complexes), four structures greater than 50 years old, nine buildings/structures less than 50 years old, one state park, and one parkway. The Niagara Reservation/State Park is a National Historic Landmark that includes part of the Robert Moses Parkway.

Three State/National Register Listed Individual properties and two State/National Register Listed Historic Districts are in the project study area:

- Old Customs House (90NR01962), 2245 Whirlpool Street
- Niagara Falls Public Library/Carnegie Building (90NR01965), 1022 Main Street
- James G. Marshall House (04NR000709) 740 Park Place
- Park Place Historic District (10NR06113)
- Chilton Avenue-Orchard Parkway Historic District; 10NR06119

The NRL Old Customs House (90NR01962) at 2245 Whirlpool Street abuts the APE. The Old Customs House does not have a setback from the street. Its east façade and south lawn border the existing concrete sidewalk. Four properties (contributing) located in two NRL Historic Districts have associated property in or adjacent to the proposed road reconstruction along Whirlpool Street.

A total of 39 individual State/National Register Eligible historic resources are in the study area (see Section 4.4). Four contributing resources in the NRL Chilton Avenue-Orchard Parkway Historic District have associated property adjacent to the proposed road reconstruction along Whirlpool Street—605 Chilton Avenue; 614 Chilton Avenue; 609 Orchard Parkway (Henry Wasnide House); and, 620 Orchard Parkway (Herman Hain House).

Landscape features for the above contributing resources generally include grassy strips, granite curbing, sections of lawn, and concrete sidewalks.

The present study recommends 23 individual properties as NRHP-eligible (see Appendix A HRI Forms). One of the recommended resources, Aquarium of Niagara at 701 Whirlpool Street, is adjacent to the proposed Project. The aquarium property is located between Whirlpool and Third streets. Associated landscape features on the parcel include a landscaped lawn, grassy strip, mature trees, parking lot, and concrete sidewalk.

Upper Main Street Historic District is recommended as potentially eligible for listing in the S/NRHP under Criterion C as a largely intact, contiguous collection of commercial buildings associated with a period of intense development and growth in the history of City of Niagara

Falls from ca. 1850s through 1950s. The initial recommendation for the Upper Main Street Historic District includes 23 contributing resources, four non-contributing resources, and three non-contributing vacant parcels (see Table 4.1). This possible historic district encompasses resources along the west and east sides of Main Street in the neighborhood historically known as Bellevue/Suspension Bridge/Niagara City in the northwestern section of the City of Niagara Falls. Preliminary boundaries as identified by the current study begin at Michigan Avenue at the district's southern end and extend north to Ontario Avenue. The proposed district is located on the eastern edge of the study area. Note, properties on the east side of Main Street are not in the study area.

5.3 RECOMMENDATIONS

Archaeology – With regard to the reconstruction of Whirlpool Street; if the depth of disturbance resulting from the reconstruction does not exceed the original construction depth, there should be no concerns regarding that part of the project (Figure 5.1). If the vertical APE exceeds the present disturbance, measures may need to be taken based on consultation and may include construction monitoring. To address the relocation of portions of Whirlpool Street to the west, it is recommended that shovel testing be conducted in sensitive areas along the west side of the street, where feasible. It is also recommended that sensitive portions of the APE also be shovel tested to address the impacts of trail construction, removal of the parkway overpass over the Whirlpool Bridge and landscaping (Figures 5.2 and 5.3). The original parkway construction was highly destructive and was built largely on a rail bed with multiple tracks (see Section 2.3.3). As a result of this prior disturbance and the natural shallowness of the soil, no archaeological testing is recommended for the area occupied by the parkway. Mechanical trenching may be undertaken if the shovel testing indicates the need.

Architecture – With one exception there are no National Register Listed or Eligible buildings that will be directly affected by the proposed project. No additional architectural survey work is recommended. The railroad bridge over Whirlpool Street that is part of the approach to the unused rail bridge over the gorge may be removed as part of the project. While the bridge over Whirlpool Street is not individually eligible for the S/NRHP, it may contribute to the eligibility of the bridge over the gorge. This issue can be resolved through consultation with NYSHPO.

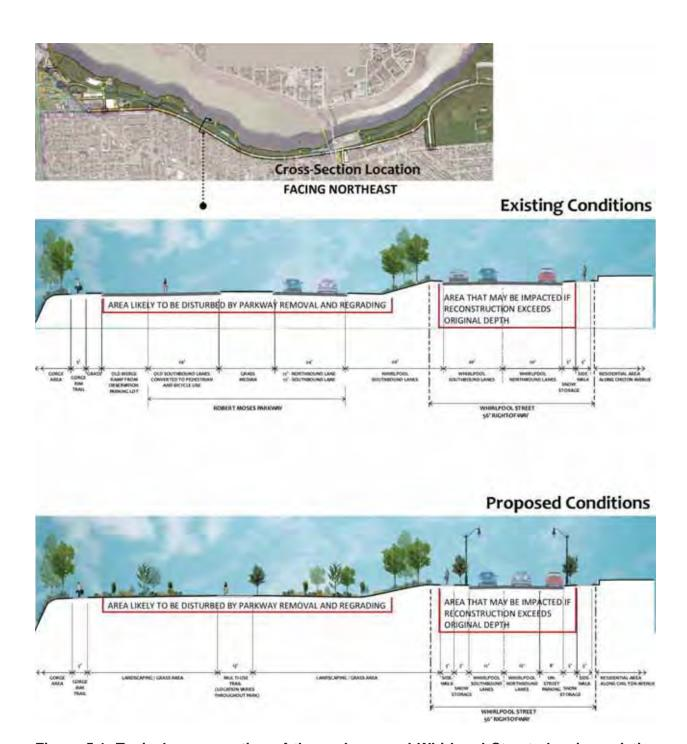


Figure 5.1. Typical cross-section of the parkway and Whirlpool Street showing existing and proposed conditions (after Parsons Transportation 2015).



Figure 5.2. Areas of proposed shovel testing in the southern portion of the APE (aerial: Google 2014).



Figure 5.3. Areas of proposed shovel testing in the northern portion of the APE (aerial: Google 2014).

6.0 References

Abel, Timothy J.

2005 Stage 1A Archaeological Assessment, John B. Daly Blvd. Extension, City of Niagara Falls, Niagara *County, New York*. Timothy J. Abel, Ph.D., Carthage, NY.

Abler, Thomas S., and Elisabeth Tooker

1978 Seneca. In *Northeast*, edited by Bruce G. Trigger, pp. 505-517. Handbook of North American Indians, vol. 15, William C. Sturtevant, general editor. Smithsonian Institution, Washington, D.C.

Adams, Edward Dean

1927 Niagara Power; History of the Niagara Falls Power Company 1886-1918. Vol 1. Bartlett Orr Press, New York.

Aquarium of Niagara

2009 Aquarium of Niagara: A Brief History. Electronic document, http://www.aquariumofniagara.org/history.htm, accessed January 9, 2015.

Arcara, Richard J.

2002 Decision and Order 93-CV-688A: The Seneca Nation of Indians, the Tonawanda Band of Seneca Indians, and the United States of America v. the State of New York; et al. United States District Court, Western District of New York, Buffalo.

Barton, James L.

1879 Early Reminiscences of Buffalo and Vicinity. In *Publications of the Buffalo Historical Society*, pp. 153-178, vol. 1. Bigelow Brothers, Buffalo.

Beardsley, Richard K., Preston Holder, Alex D. Krieger, Betty J. Meggers, John B. Rinaldo, and Paul Kutsche

1956 Functional and Evolutionary Implications of Community Patterning. In Seminars in Archeology: 1955, edited by R. Wauchope et al. *Memoirs of the Society of American Archaeology*, No. 11:129-155. Salt Lake City, UT.

Beauchamp, William M.

1900 Aboriginal Occupation of New York. New York State Museum Bulletin 7(32). Albany.

Beers, D.G., W. Upton, J.H. Doty, and J. Lanagan

1875 Atlas of Niagara and Orleans Counties, New York. Beers, Upton & Company, Philadelphia.

Belfast, Jesse A., D.G. Bastiannini, C.J., Peterson, R.E. Newlan, and A.L. Valko

2007 Evaluation of Building & Structures at the Land Ports of Entry in New York. Volume 1. Michael Baker Jr, Inc., Moon Township, PA. Prepared for U.S. Department of Homeland Security, Arlington, VA.

Berton, Pierre

1992 Niagara; A History of the Falls. Kodansha International, Tokyo and New York.

Blanche, Bill

1961 Intakes are Intricate Job. Niagara Falls Gazette, February 5, 1961.

Brasser, T.J.

1978 Early Indian-European Contacts. In *Northeast*, edited by Bruce G. Trigger, pp. 78-88. Handbook of North American Indians, vol 15, William C. Sturtevant, general editor. Smithsonian Institution, Washington, D.C.

Buffalo Courier-Express

1965 \$1.5-million Aquarium Opens in Falls. Buffalo Courier-Express (NY), 13 June, p. 6A.

Calkin, P.E., and K.E. Miller

1977 Late Quaternary Environment and Man in Western New York. Annals of the New York Academy of Sciences 288:297-315.

Calloway, Colin G.

1995 The American Revolution in Indian Country; Crisis and Diversity in Native American Communities. Cambridge University Press, London and New York.

Commissioners of the State Reservation at Niagara

1887 Supplemental Report of the Commissioners of the State Reservation at Niagara. Transmitted to the New York State Legislature, January 31, 1887. The Argus Company, Printers, Albany. On file at the Library of Congress, Washington, D.C.

Crawford, G.W., D.G. Smith, and V.E. Bowyer

1997 Dating the Entry of Corn (Zea mays) into the Lower Great Lakes Region. *American Antiquity* 62:112-119.

D'Agostino, J.P.

1958 Lake Tonawanda: History and Development. M.A. thesis. Department of Geology, State University of New York at Buffalo.

Dawson, A.R.Z.

1996 [1860] *1860 Niagara County, New York*. Reprint. Niagara County Genealogical Society, Lockport, NY.

Dragoo, Don W.

1963 Mounds for the Dead: An Analysis of the Adena Culture. Annals of the Carnegie Museum, Volume 37, Pittsburgh.

Dumych, Daniel M.

1996 Niagara Falls. Image of America Series. Arcadia Publishing, Charleston, SC.

1998 Niagara Falls. Volume II. Images of America Series. Arcadia Publishing, Charleston, SC.

Dunn, Edward T.

2000 A History of Railroads in Western New York. 2nd Ed. Canisius College Press, Buffalo.

Dunnigan, Brian Leigh

1996 Siege—1759; The Campaign Against Niagara. Old Fort Niagara Association, Inc., Youngstown, NY.

Ellis, David M., James A. Frost, Harold C. Syrett, and Harry J. Carmen 1967 *A History of New York State*. Cornell University Press, Ithaca, NY.

Engelbrecht, William

2003 Iroquoia: The Development of a Native World. Syracuse University Press, Syracuse.

- 2004 "Northern New York Revisited." In *A Passion for the Past: Papers in Honour of James F. Pendergast*, James V. Wright and Jean-Luc Pilon, eds., 125-144. Mercury Series, Archaeological Paper 164. Canadian Museum of Civilization, Gatineau, Quebec.
- Engelbrecht, William E., Eric G. Hansen, James E. Hartner, Elaine B. Herold, and John D. Holland 1993 *Prehistory of Western New York*. The Archaeological Survey, Department of Anthropology, State University of New York at Buffalo and The Frederick M. Houghton Chapter, New York State Archaeological Association, Buffalo.

Fitting, James E.

- 1968 Environmental Potential and the Postglacial Readaptation in Eastern North America. *American Antiquity* 33(4):441-445.
- 1975 Climatic Change and Cultural Frontiers in Eastern North America. *Michigan Archaeologist* 21:25-39.

French, J.H.

1980 [1860] *Historical and Statistical Gazetteer of New York State.* R.P. Smith, Syracuse. Reprinted by Heart of the Lakes Publishing, Interlaken, NY. 1980.

Funk, Robert E.

- 1972 Early Man in the Northeast and the Late Glacial Environment. *Man in the Northeast* 4:7-42.
- 1978 Post-Pleistocene Adaptations. In *Northeast*, edited by Bruce G. Trigger, pp. 16-27. Handbook of North American Indians, vol 15, William C. Sturtevant, general editor. Smithsonian Institution, Washington, D.C.
- 1991 The Middle Archaic in New York. Journal of Middle Atlantic Archaeology 7:7-18.
- 1993 Archaeological Investigations in the Upper Susquehanna Valley, New York State, Volume 1. Persimmon Press, Buffalo.
- Funk, Robert E., and Frank F. Schambach

1964 Probable Plano Points in New York State. Pennsylvania Archaeologist 34:90-93.

Galarneau. Andrew Z.

2000 Wasted Wonder. Buffalo News, September 24, 2000:A/1, 4

Genter, Vernette

- 1999 War of 1812 Devastated Earliest Settlements; Later Reorganizations Chipped Away at Cambria. *The Buffalo News*, Local Section, March 21:NC2.
- 2001 The Evolution of Niagara County. Town of Cambria website, Sanborn, NY. Eelectronic document, http://www.townofcambria.com/historian.htm, accessed October 29, 2009.

Goldman, Mark

1983 *High Hopes; The Rise and Decline of Buffalo, New York.* State University of New York Press, Albany.

Gordon, William R.

1970 90 Years of Buffalo Railways, 1860-1950. Np, Rochester, NY.

Gramly, Richard M.

1977 Deerskins and Hunting Territories: Competition for a Scarce Resource in the Northeast. *American Antiquity* 42:601.

Gramly, Richard M., and Robert E. Funk

1990 What is Known and Not Known About the Human Occupation of the Northeastern United States Until 10,000 B.P. *Archaeology of Eastern North America* 18:5-32.

Grande, Joseph A.

1982 Peter B. Porter and the Buffalo-Black Rock Rivalry. *Adventures in Western New York History*, vol. XXVII. Buffalo and Erie County Historical Society, Buffalo.

Granger, Joseph E.

1978 Meadowood Phase Settlement Pattern in the Niagara Frontier Region of Western New York. Anthropological Papers, Museum of Anthropology, University of Michigan 65. Ann Arbor.

Griffin, James B.

1967 Eastern North American Archaeology: A Summary. Science 156:175-191.

Hall, Lee

1995 Olmsted's America; An Unpractical Man and His Vision of Civilization. Little, Brown and Company, New York.

Hart, John P.

- 1999 "Dating Roundtop's Domesticates: Implications for Northeast Late Prehistory." In *Current Northeast Paleoethnobotany*, John P. Hart, ed., 47-68. New York State Museum Bulletin 494. State Education Department, Albany.
- 2000 New Dates from Classic New York Sites: Just How Old are Those Longhouses? *Northeast Anthropology* 60:1-22.
- 2011 The Death of Owasco-Redux. In *Current Research in New York Archaeology: A.D. 700-1300*, edited by Christina B. Rieth and John P. Hart, pp. 95-107. New York State Museum Record 2. New York State Education Department, Albany. Electronic document, http://www.nysm.nysed.gov/publications/record/, accessed February 4, 2014.

Hart, John P., and Hetty Jo Brumbach

2003 The Death of Owasco. American Antiquity 68(4):737-752.

Hart, John P., Robert G. Thompson, and Hetty Jo Brumbach

2003 Phytolith Evidence for Early Maize (Zea Mays) in the Northern Finger Lakes Region of New York. *American Antiquity* 68(4):619-640.

Hartner, James, Christine Longiaru, and Amy Sanderson

1998 Archaeological and Architectural Reconnaissance Survey 1998-1999, Reconstruction and Widening of Portage Road from Pine Avenue to Main Street, City of Niagara Falls, Niagara County, New York. Reports of the Archaeological Survey 30 (13). State University of New York at Buffalo.

Hatch Mott MacDonald

2009 Pre-Draft Project Scoping Report: Robert Moses State Parkway South Segment. Volume 1. June. Hatch Mott MacDonald, Buffalo.

Hauptman, Laurence M.

2000 Who Owns Grand Island (Erie County, New York)? In *Treaty of Canandaigua 1794; 200 Years of Treaty Relations between the Iroquois Confederacy and the United States,* edited by G. Peter Jemison and Anna M. Schein, pp. 127-148. Clear Light Publishers, Sante Fe, NM.

Higgins, Bradford A., P.S. Puglia, R.P. Leonard, T.D. Yoakum, and W.A. Wirtz

1972 Soil Survey of Niagara County, New York. U.S. Department of Agriculture, Soil Conservation Service in cooperation with Cornell University Agriculture Experiment Station. U.S. Government Printing Office, Washington, D.C.

Hoeman, Peter, and James Hartner

2000 Archaeological Reconnaissance Survey, 2000-2001, PIN 5410.46.121, BIN 1 068229, Replacement of the Robert Moses Parkway (NY Route 957A) Bridge over the Sewage Treatment Plant Services Road, City of Niagara Falls, Niagara County, New York. Reports of the Archaeological Survey 32 (11), Archaeological Survey, State University of New York at Buffalo.

Hoffman, Bernard B.

1961 Cabot to Cartier: Sources for an Historical Ethnography of Northeastern North America 1497-1550. University of Toronto Press, Toronto.

Houghton, Frederick

1909 Indian Occupancy of the Niagara Frontier and Indian Village, Camp, and Burial Sites in the Niagara Frontier. Bulletin of the Buffalo Society of Natural Sciences 9(2).

Hunt, George T.

1940 The Wars of the Iroquois: A Study in Inter-tribal Trade Relations. University of Wisconsin Press, Madison.

Hyde, Jed Alfred

1945 History of the First Congregational Church, Niagara Falls, 90th Anniversary. Unpublished history.

Jenkins, Ellen, and Larissa Thomas

2012 National Register Nomination Form, Schoellkopf Power Station 3 Site, City of Niagara Falls, Niagara County, New York. TRC Environmental Group, Norcross, GA.

Johnson, Crisfield

1876 Centennial History of Erie County, New York. Printing House of Matthews & Warren, Buffalo.

Kastl, Richard A.

2005 Cultural Resource Management Survey, 2005-2006 Highway Program, Reconstruction of Rainbow Boulevard (North and South) Addendum, City of Niagara Falls, Niagara County, New York. Public Archaeology Facility, Binghamton University, Binghamton, NY.

Kelleran, Ann

1960 Old Fort Niagara. *Adventures in Western New York History*, vol. I. Buffalo and Erie County Historical Society, Buffalo.

Kieber, David B., and Mark S. Aldenderfer

1983 Cultural Resource Investigations for LaSalle Arterial Junction with I-190, City of Niagara Falls, Niagara County, New York. Reports of the Archaeological Survey 15(2). State University of New York at Buffalo.

Klug, Dick

1965 Value of Aquarium to Education Cited. Niagara Falls Gazette, 13 January.

Kraft, Herbert C.

1986 *The Lenape: Archaeology, History, and Ethnology*. The New Jersey Historical Society, Newark.

Kowsky, Francis R., and Martin Wachadlo

2007 Historic Industrial Reconnaissance Survey City of Niagara Falls, Niagara County, New York. Prepared under contract to City of Niagara Falls Department of Community Development, NY in conjunction with Niagara Falls Historic Preservation Commission, NY and New York State Office of Parks, Recreation, and Historic Preservation, Peebles Island, Waterford.

Landy, David

1978 Tuscarora Among the Iroquois. In *Northeast*, edited by Bruce G. Trigger, pp. 518-524. Handbook of North American Indians, vol 15, William C. Sturtevant, general editor. Smithsonian Institution, Washington, D.C.

Lewis, Clarence O.

1959 "Trench Warfare Assisted English In Capturing Fort." Fort Niagara Files, Box number 37-5-0004, Niagara County Office of County Historian, Lockport, NY.

Longiaru, Christine M., Francis R. Kowsky, Martin Wachadlo, and Pamela Pollack 2005 Historic Resources Intensive Level Survey Phase I—Downtown Neighborhood, City of Niagara Falls, New York. CBCA, PC, Buffalo.

Macleod, Rob Roy

1969 *Cinderella Island*. Second Printing. The Grand Island Chamber of Commerce, Grand Island, NY.

MacNeish, Richard S.

1952 Iroquois Pottery Types: A Technique for the Study of Iroquois Prehistory. National Museum of Canada, Bulletin 124, Anthropological Series No. 31. The Minister of Resources and Development, Ottawa.

Mason, Ronald J.

1981 Great Lakes Archaeology. Academic Press, New York.

Meinig, D.W.

1966 Elaboration and Change, 1850's-1960's. In *Geography of New York State*, edited by J.H. Thompson, pp. 172-200. Syracuse University Press, Syracuse.

Miller, N.G.

1973 Late Glacial and Early Post Glacial Vegetation Change in Southwestern New York State. New York State Museum and Science Service, Bulletin 420, Albany.

Miller, Virginia

1964 Aquarium to Display Rare Fish. Niagara Falls Gazette, n.d. June.

Monroe Fordham Regional History Center, The

n.d. First Congregational United Church of Christ website, The Monroe Fordham Regional History Center, Buffalo State College. Electronic document, http://monroefordham.org/churches/First_Congregational.html, accessed May 18, 2015.

Muller, E.H.

1977 Late Glacial and Early Postglacial Environments in Western New York. *Annals of the New York Academy of Sciences* 288:223-233.

National Park Service (NPS)

2002 How to Apply the National Register Criteria for Evaluation, Bulletin 15. U.S. Department of the Interior, National Park Service, Washington, D.C.

Nelson, Bill

1965 Visitors to Aquarium to See Porpoises Frolic in Big Tank. *Niagara Falls Gazette*, 27 February.

New York State Education Department (NYSED)

2004 Cultural Resources Survey Program Workscope Specifications for New York State Department of Transportation Projects. New York State Education Department, Albany.

New York State Office of Parks, Recreation, and Historic Preservation (NYS OPRHP)

nd State Preservation Historical Information Network Exchange (SPHINX). Database of cultural resources at NY State Office of Parks, Recreation, and Historic Preservation, Peebles Island, Waterford. Electronic database, accessed October 21, 2009.

Niagara Falls Thunder Allev

2009a Chronicles of Our Early Settlers, 1600-1900. Niagara Falls Thunder Alley, Niagara Falls, Ontario. Electronic document, http://www.niagarafrontier.com/work.html, accessed May 19, 2015.

- 2009b History of Power. Niagara Falls Thunder Alley, Niagara Falls, Ontario. Electronic document, http://www.niagarafrontier.com/power.html#Origins, accessed May 19, 2015.
- 2009c Origins of Niagara; A Geological History. Niagara Falls Thunder Alley, Niagara Falls, Ontario. Electronic document, http://www.niagarafrontier.com/origins.html, accessed May 19,, 2015.

Niagara Falls Gazette, The

1930 First Congregational Church Observes 75th Anniversary. The Niagara Falls Gazette, 27 October:14-15.

1964 Aquarium Coming (rendering). 3 June.

Nichols, John B.

1928 Notes on rock crevice burials in Jefferson County at Point Peninsula. *Researches and Transactions of the New York State Archaeological Association* 5(4). Rochester.

Noble, William C.

1975 Corn and the Development of Village Life in Southern Ontario. *Ontario Archaeology* 5:37-46.

Old Fort Niagara

2004 Old Fort Niagara, Youngstown, NY. Old Fort Niagara Association, Inc., Youngstown, NY. Electronic document, http://www.oldfortniagara.org/history, accessed May 19, 2015.

Orr, J.W.

1842 "Chart of Niagara Falls the Shores and Islands, 1842. In *Pictorial Guide to the Falls of Niagara: A Manual for Visitors*. Press of Salisbury and Clapp, Buffalo.

Parker, Arthur C.

1922 The Archaeological History of New York. New York State Museum Bulletin Nos. 235-238. Albany.

Pechuman, L.L.

1958 Niagara County and its Towns. *Occasional Contributions of the Niagara County Historical Society*, No. 13. Lockport.

Pool, William

1897 Landmarks of Niagara County, New York. D. Mason & Co., Syracuse, NY.

Prezzano, Susan C.

1988 Spatial Analysis of Post Mold Patterns at the Sackett Site, Ontario County, New York. *Man in the Northeast* 35:27-45.

Ramsden. Peter G.

1978 An Hypothesis Concerning the Effects of Early European Trade among Some Ontario Iroquois. *Canadian Journal of Archaeology* #2.

Ritchie, William A.

1937 [1936] A Prehistoric Fortified Village Site at Canandaigua, Ontario County, New York. Researches and Transactions of the New York State Archaeological Association, Lewis H. Morgan Chapter, Vol. VIII, No. 2. Lewis H. Morgan Chapter, Rochester, NY. Reprinted from: Research Records of the Rochester Museum of Arts and Sciences, No. 3. Rochester Museum of Arts and Sciences.

1944 *The Pre-Iroquoian Occupations of New York State*. Rochester Museum Memoir No. 1. Rochester Museum of Arts and Sciences, Rochester, NY.

1955 The Northern Burial Cult. Pennsylvania Archaeologist 25:45-50.

1980 The Archaeology of New York State. Revised edition. Harbor Hill Books, Harrison, NY.

Ritchie, William A., and Don W. Dragoo

1960 The Eastern Dispersal of Adena, New York. *New York State Museum and Science Service Bulletin* 379. University of the State of New York, Albany.

Ritchie, William A., and Robert E. Funk

1973 Aboriginal Settlement Patterns in the Northeast. New York State Museum, Memoir 20. Albany.

Ritchie, William A., and Richard S. MacNeish

1949 The Pre-Iroquoian Pottery of New York State. American Antiquity 15(2):97-124.

Ronne & Washburn

1924 Buffalo & Niagara Frontier from the Air. Ronne & Washburn Aerial Photographers, Buffalo.

Salwen, Bert

1975 Post Glacial Environments and Cultural Change in the Hudson River Basin. *Man in the Northeast* 10:43-70.

Sanborn Map Co.

1888 Niagara Falls, New York. Sanborn Map and Publishing Company, New York.

1892 Niagara Falls, New York. Sanborn-Perris Map Co. Limited, New York.

1897 Insurance Maps of Niagara Falls, New York. Sanborn-Perris Map Co. Ltd, New York.

1914 Insurance Maps of Niagara Falls, New York. Sanborn Map Company, New York.

1914-1950 Insurance Maps of Niagara Falls, New York. 2 vols. Sanborn Map Company, New York.

1955 Insurance Maps of Niagara Falls, New York. 2 vols. Sanborn Map Company, New York.

Sanford and Co.

1878 History of Niagara County, New York. Sanford and Co., New York.

Schieppati, Frank J., Mark A. Steinback, and Christine M. Longiaru

2010 Phase IA Cultural Resources Investigation for the Robert Moses State Parkway Reconfiguration Project, South Segment, City of Niagara Falls, Niagara County, New York. Panamerican Consultants, Inc., Buffalo Branch, Buffalo. Prepared for Hatch Mott MacDonald, Buffalo.

Schulenberg, Janet K.

2002 "New Dates for Owasco Pots." In *Northeast Subsistence Settlement Change AD 700-1300*, John P. Hart and Christina Rieth, eds., 153-165. New York State Museum Bulletin 496. State Education Department, Albany.

Scott, Stuart D., and Patricia Kay Scott

1983 The Niagara Reservation: Archaeological and Historical Resource Survey, 1983. New York State Office of Parks, Recreation, and Historic Preservation, Historic Sites Bureau, Albany.

Shaw, Ronald E.

1990 Erie Water West; A History of the Erie Canal, 1792-1854. Paperback ed. The University of Kentucky Press, Lexington.

Shorpy

Ca. 1906 "Mills along the gorge." Niagara Falls, New York. Detroit Publishing Company. Shorpy website. Electronic database, http://www.shorpy.com/node/11389, accessed May 19, 2015.

Silsby, Robert W.

1961 The Holland Land Company in Western New York. *Adventures in Western New York History*, vol. VIII. Buffalo and Erie County Historical Society, Buffalo,

Smith, H(enry) Perry

1884 History of Buffalo and Erie County. 2 vols. D. Mason & Co., Publishers, Syracuse, NY.

Snethkamp, Pandora E.

1974 The Claud 1 Site: A Stratified Susquehanna-Lamoka Component in the Genesee Valley. Unpublished manuscript, Department of Anthropology, State University of New York at Buffalo, Buffalo.

Snow. Dean R.

1980 The Archaeology of New England. Academic Press, New York.

2000 The Iroquois. Blackwell, Cambridge, MA. Original 1994.

Spence, Michael W.

1967 A Middle Woodland Burial Complex in the St. Lawrence Valley. *National Museum of Canada Anthropological Papers*, No. 14.

Stoner, J.J.

1882 *Niagara Falls, N.Y., 1882* [Bird's-eye View]. Henry Wellge, contributor. J.J. Stoner, Publisher, Madison, WI.

Stothers, David M.

1977 The Princess Point Complex. National Museum of Canada, *Archaeological Survey of Canada Paper* No. 58.

Squier, Ephraim G.

1851 Antiquities of the State of New York. Geo. H. Derby and Co., Buffalo.

Sykes, Clark M.

1980 Swidden Horticulture and Iroquois Settlement. *Archaeology of Eastern North America* 8:45-52.

Tooker, Elisabeth

1978 The League of the Iroquois: Its History, Politics, and Ritual. In *Northeast*, edited by Bruce G. Trigger, pp. 418-441. Handbook of North American Indians, vol. 15, William C. Sturtevant, general editor. Smithsonian Institution, Washington, D.C.

Trigger, Bruce G.

- 1976 The Children of Aataentsic: A History of the Huron People to 1660. McGill-Queens University Press, Montréal.
- 1978 Early Iroquois Contacts with Europeans. In *Northeast*, pp. 344-356. Handbook of North American Indians, vol. 15, William C. Sturtevant, general editor. Smithsonian Institution, Washington, D.C.

Trubowitz, Neil L.

1978 Highway Archaeology and Settlement Study in the Genesee Valley. Unpublished Ph.D. Thesis. Department of Anthropology, State University of New York at Buffalo.

Tuck, James A.

- 1971 Onondaga Iroquois Prehistory: A Study in Settlement Archaeology. Syracuse University Press, Syracuse.
- 1978a Northern Iroquoian Prehistory. In *Northeast*, edited by Bruce G. Trigger, pp. 322-333. Handbook of North American Indians, vol. 15, William C. Sturtevant, general editor. Smithsonian Institution, Washington, D.C.
- 1978b Archaic Burial Ceremonialism in the Far Northeast. In *Essays in Northeastern Anthropology in Memory of Marian E. White*, edited by W. Englebrecht and D. Grayson (eds). Department of Anthropology, Franklin Pierce College, Rindge, NH.

Turner, Orsamus

1974 [1850] *Pioneer History of the Holland Purchase of Western New York.* Geo. H. Derby and Co., Buffalo. Rpt: James Brunner, Geneseo, NY.

USA Niagara Development Corporation

2009 Projects in *The Revitalization Initiative of Downtown Niagara Falls, USA*. USA Niagara Falls Development Corporation, Niagara Falls, NY. Electronic document, http://www.usaniagara.com/projects_display.asp?id=15, accessed May 20, 2015.

United States Army Corps of Engineers

1919 Map of Niagara River. U.S. Army Corps of Engineers, Washington, D.C.

United States Geological Survey (USGS)

- 1901 Niagara Falls, N.Y. Quadrangle, New York, 15 Minute Series (Topographic). U.S. Geological Survey Washington, D.C. On file, Historic USGS Maps of New England & New York. Dimond Library, Documents Department & Data Center, University of New Hampshire, Durham. Electronic document, http://docs.unh.edu/NY/niag01se.jpg, accessed May 12, 2015.
- 1995 *Niagara Falls Quadrangle, New York-Ontario.* 7.5 Minute Series (Topographic). U.S. Geological Survey, Department of the Interior, Denver, CO.

Urban Design Group

1991 *Historical Inventory of Niagara Falls, New York*. Urban Design Group, State University of New York at Buffalo.

Van Diver, Bradford B.

1985 Roadside Geology of New York. Mountain Press Publishing Company, Missoula, MT.

War Department

1921 Diversion of Water from the Great Lakes and the Niagara River. Report of Board of Engineers for Rivers and Harbors. United States War Department, Government Printing Office, Washington, D.C.

Wellman, Judith

2012 Survey of Sites Relating to the Underground Railroad, Abolitionism, and African American Life in Niagara Falls and Surrounding Area, 1820-1880. Historic Resources Survey Report. Historical New York Research Associates, Inc., Fulton, NY. Prepared for EDR Companies, Syracuse, and the Niagara Falls Underground Railroad Heritage Area Commission. Niagara Falls, NY.

Whallon, Robert

1968 Investigations of Late Prehistoric Social Organization in New York State. In *New Perspectives in Archaeology*, edited by Sally and Lewis Binford. Aldine, Chicago.

White, Marian E.

- 1960 Niagara Frontier Iroquois Village Movements. *Eastern States Archaeological Federation Bulletin* 19:16.
- 1961 Iroquois Culture History in the Niagara Frontier Area of New York State. *Anthropological Papers*, No. 16. Museum of Anthropology, University of Michigan.
- 1963 Settlement Pattern Change and the Development of Horticulture in the New York-Ontario Area. *Pennsylvania Archaeologist* 33:1-12.
- 1971 Ethnic Identification and Iroquois Groups in Western New York and Ontario. *Ethnohistory* 18:19-38.
- 1978a Neutral and Wenro. In *Northeast*, edited by Bruce G. Trigger, pp. 407-411. Handbook of North American Indians, vol. 15, William C. Sturtevant, general editor. Smithsonian Institution, Washington, D.C.
- 1978b Erie. In *Northeast*, edited by Bruce G. Trigger, pp. 412-417. Handbook of North American Indians, vol. 15, William C. Sturtevant, general editor. Smithsonian Institution, Washington, D.C.

Williams, Edward T.

1921 Niagara County New York; A Concise Record of Her Progress and People, 1821-1921. 2 vols. J.H. Beers and Co., Chicago.

Williams, Marjorie F.

1972 A Brief History of Niagara Falls, New York. Niagara Falls Public Library, Niagara Falls, NY.

Wright, James

1964 *The Ontario Iroquois Tradition*. Unpublished Ph.D. thesis, Department of Anthropology, University of Wisconsin.

Wurst, LouAnn

1997 Under the Rainbow: The Archaeology of 19th Century Niagara Falls, NY, Report of Stage 3 Data Recovery Investigations, Rainbow Plaza Renovation Project, City of Niagara Falls (MCD 06340) Niagara County, New York. Public Archaeology Facility, State University of New York at Binghamton.