### Niagara Gorge Corridor

Robert Moses Parkway Removal Main Street to Findlay Drive Niagara Falls, NY

### Design Report/ Environmental Assessment

## Appendix N - Full SEQRA EAF Part 1

PIN 5761.90

**July 2016** 

In cooperation with:

New York State Department of Transportation New York Power Authority USA Niagara Development Corporation The City of Niagara Falls, NY





#### NEW YORK STATE DEPARTMENT OF ENVIRONMENTAL CONSERVATION

Division of Environmental Permits, Region 9 270 Michigan Avenue, Buffalo, NY 14203-2915 P: (716) 851-7165 | F: (716) 851-7168 www.dec.ny.gov

March 17, 2016

Ms. Karen Terbush NYS Office of Parks, Recreation & Historic Preservation 625 Broadway Albany, New York 12238

Dear Ms. Terbush:

SEQR Lead Agency Designation Robert Moses Parkway Removal Project Main Street to Findlay Drive City of Niagara Falls, Niagara County

In response to your February 16, 2016, notice regarding the above-noted, please be advised of the following:

1. We have reviewed the available information in the New York State Natural Heritage Program database on known occurrences of rare or state-listed animals and plants, of significant natural communities, and other significant habitats. The following occurrences were identified in the area of the project site:

| Common Name                           | Scientific<br>Name                | Status     | Last Documented | Location                         |
|---------------------------------------|-----------------------------------|------------|-----------------|----------------------------------|
| Calcareous<br>Talus Slope<br>Woodland | N/A                               | Unlisted   | 2000            | Niagara Gorge<br>Whirlpool Woods |
| Calcareous Cliff<br>Community         | N/A                               | Unlisted   | 2000            | Niagara Gorge<br>Whirlpool Woods |
| Lesser-Fringed<br>Gentian             | Gentianopsis<br>virginata         | Endangered | 2009            | Niagara Gorge<br>Whirlpool Woods |
| Woodland<br>Bluegrass                 | Poa sylvestris                    | Endangered | 1988            | Niagara Falls, top of gorge      |
| Smooth Cliff<br>Brake                 | Pellaea glabella<br>ssp. glabella | Threatened | 2011            | Niagara Gorge<br>Railway Trail   |
| Elk Sedge                             | Carex garberi                     | Endangered | 2009            | Niagara Gorge<br>Railway Trail   |



| Common Name             | Scientific<br>Name               | Status     | Last<br>Documented | Location                                                                |
|-------------------------|----------------------------------|------------|--------------------|-------------------------------------------------------------------------|
| Sky Blue Aster          | Symphyotrichum<br>oolentangiense | Endangered | 2011               | Niagara Gorge<br>Whirlpool Woods<br>and De Veaux<br>Woods State<br>Park |
| Slender Blazing<br>Star | Liatris<br>cylindracea           | Endangered | 2011               | Niagara Gorge<br>Whirlpool Woods                                        |

It is recommended that a professional familiar with the identification of these species undertake a survey of the literature and determine if the proposed project area contains habitats which would favor these species. If favorable habitats exist, a field survey would be needed to determine if the species is actually present. If populations of the threatened species are found to be in the project area, project modification should be considered to avoid or minimize impact. Additionally, if your project or action is within or near an area with a rare animal, a permit may be required if the species is listed as endangered or threatened and the department determines the action may be harmful to the species or its habitat.

For most sites, comprehensive field surveys have not been conducted; the above information only includes records from our databases. We cannot provide a definitive statement on the presence or absence of all rare or state-listed species or significant natural communities. This information should not be substituted for on-site surveys that may be required for environmental impact assessment.

It should be noted that native plant communities adjacent to the project site in the Niagara gorge and at De Veaux Woods have the potential to be impacted by the introduction of non-native species and non-local genotypes of native species in the final landscaping component of this project. Additionally, plant communities that exist on the gorge wall in "seepage" areas have the potential to be impacted by changes to surface and sub-surface hydrological patterns that may be affected by this project.

Prior studies and potential future projects that address ecological restoration have been conducted and proposed for the gorge and gorge rim areas both in and adjacent to the proposed project site. We recommend that NYS Office of Parks, Recreation & Historic Preservation review these studies, and if necessary, coordinate project plans and actions with organizations that have an interest in ecological restoration as related to this project. For more information on these studies and projects, please contact Mr. Timothy DePriest of the Division of Fish, Wildlife & Marine Resources at 716/851-7010.

Ms. Karen Terbush March 17, 2016 Page 3

- The project area is located within a designated "Globally Significant Important Bird Area" by Audubon International. The project design should therefore take into consideration the impact to migratory songbird habitat that may be affected by the project.
- Since project activities will involve land disturbance of 1 acre or more, the project sponsor, owner or operator is required to obtain a State Pollutant Discharge Elimination System General Permit for Stormwater Discharges from Construction Activity (GP-0-15-002). This General Permit requires the project sponsor, owner or operator to control stormwater runoff according to a Stormwater Pollution Prevention Plan (SWPPP), which is to be prepared prior to filing a Notice of Intent (NOI) and prior to commencement of the project. More information on General Permit GP-0-15-002, as well as the NOI form, is available on the Department's website at <a href="https://www.dec.ny.gov/chemical/43133.html">www.dec.ny.gov/chemical/43133.html</a>. Information on permitting requirements and preparation of a necessary Stormwater Pollution Prevention Plan (SWPPP) is available on the Department's website at <a href="https://www.dec.ny.gov/chemical/8468.html">www.dec.ny.gov/chemical/8468.html</a>.

The City of Niagara Falls is designated as an MS4 community. The project sponsor, owner or operator of a construction activity that is subject to the requirements of a regulated, traditional land use control MS4 shall have their SWPPP reviewed and accepted by the MS4 community. The "MS4 SWPPP Acceptance" form must be signed by the principle executive officer or ranking elected official from the MS4 community, or by a duly authorized representative of that person, and submitted along with the NOI, to the Department at NOTICE OF INTENT, NYSDEC, Bureau of Water Permits, 625 Broadway, 4th Floor, Albany, New York 12233-3505, telephone: 518/402-8111 to receive Department approval before construction commence.

 As indicated on the EAF, several remediation sites were identified in the area of the proposed project. For information on these sites and how they may affect the project, please contact the Division of Environmental Remediation at 716/851-7220.

We concur that the NYS Office of Parks, Recreation & Historic Preservation should act as SEQR Lead Agency, since the environmental impacts of the proposal are primarily of significance to this agency.

Ms. Karen Terbush March 17, 2016 Page 4

If you have any questions, please feel free to contact Ms. Michelle Woznick or me at 716/851-7165.

David S. Denk

. Regional Permit Administrator

MRW

ecc: Mr. Timothy DePriest, NYSDEC Division of Fish, Wildlife and Marine Resources

Mr. Andrew Giarrizzo, NYS Office of Parks, Recreation & Historic Preservation

Mr. Louis Paonessa, New York Power Authority



ANDREW M. CUOMO

**ROSE HARVEY** 

Governor

Commissioner

February 16, 2016

TO: Potentially Involved/Interested Agencies (see attached)

NAME OF ACTION: Niagara Gorge Corridor: Robert Moses Parkway (RMP) Removal Project

Main Street to Findlay Drive

LOCATION: Two-mile

Two-mile corridor along Niagara Gorge between Main Street (NYS Rt.104)

and Findlay Drive City of Niagara Falls Niagara County

SUBJECT:

**SEQR Lead Agency Designation** 

The New York State Office of Parks, Recreation and Historic Preservation (OPRHP) is proposing improvements along a two mile section of the Niagara Gorge Corridor between Main Street and Findlay Drive. The proposed project includes: the demolition/removal of all RMP expressway interchange/accessory facilities from Main Street (NYS Route 104) to Findlay Drive in the City of Niagara Falls; reconstruction of Whirlpool Street as an at-grade, two-lane, 30-MPH local road; reconstruction of Third Street from Main Street to Cedar Avenue in a manner consistent with that of Whirlpool Street; restoration of the landscape/habitat along the Niagara Gorge rim on lands reclaimed from the RMP removal; construction of a pedestrian/bicycle trail network along the Niagara Gorge rim (as part of the Niagara River Greenway's "Shoreline Trail" system); and incorporation of associated amenities/betterments.

This action is subject to review under the State Environmental Quality Review Act (SEQR). The action is a Type I action in accordance with thresholds in 6 NYCRR Part 617, the rules and regulations implementing SEQR. Enclosed are a copy of a draft Environmental Assessment Form (Part 1), and attachments including maps, schematic plans and Coastal Assessment Form and policy discussion.

OPRHP intends to serve as Lead Agency for this project in accordance with SEQR. Please complete and return the attached form to me at the above address or via fax (518-474-7013) or e-mail to Karen. Terbush@parks.ny.gov by **March 18**. Please include a description of any permits or interest you may have with respect to the proposal as well as any comments, additional information or concerns you feel need to be addressed. If within thirty (30) days from the mailing of this notification there is no response, it will be assumed that your agency has no objections to State Parks serving as lead agency for the environmental review of the project.

If you have any questions regarding this project, please feel free to contact me or Andrew C. Giarrizzo, Associate Landscape Architect, Andrew. Giarrizzo@parks.ny.gov; 716-299-0806.

Sincerely.

Karen B. Terbush

Environmental Analyst 2

ANDREW M. CUOMO

Governor

ROSE HARVEY
Commissioner

# Niagara Gorge Corridor: Robert Moses Parkway (RMP) Removal Project Main Street to Findlay Drive Potentially Involved/Interested Agencies

- City of Niagara Falls Mayor
- City of Niagara Falls City Council
- City of Niagara Falls Department of Code Enforcement
- City of Niagara Falls Department of Economic Development
- City of Niagara Falls Department of Engineering
- City of Niagara Falls Fire Department
- City of Niagara Falls Police Department
- City of Niagara Falls Department of Planning & Environmental Services
- City of Niagara Falls Department of Public Works & Parks
- Niagara Falls Water Board Water & Sewer Service
- Niagara County Legislature
- Niagara County Planning Board
- Niagara County Department of Public Works
- Niagara County Industrial Development Agency
- Greater Buffalo Niagara Regional Transportation Council
- Niagara Frontier Transportation Authority
- Niagara River Greenway Commission
- Empire State Development/USA Niagara Development Corp.
- New York Power Authority
- New York State Comptroller's Office
- New York State Department of Environmental Conservation, Region 9 Office
- New York State Department of State
- New York State Department of Transportation, Region 5 Office
- New York State Office of Parks, Recreation, and Historic Preservation, State Historic Preservation Office
- New York State Office of Parks, Recreation, and Historic Preservation, State Parks Police Niagara Falls
   State Park
- Federal Highway Administration (advisory only)
- US Army Corps of Engineers, Buffalo District (advisory only)
- US Coast Guard Buffalo Complex (advisory only)



ANDREW M. CUOMO

Governor

ROSE HARVEY
Commissioner

February 16, 2016

**RE: SEQR Lead Agency Determination** 

Niagara Gorge Corridor: Robert Moses Parkway Removal Project

Main Street to Findlay Drive

Dear Interested/Involved agency:

Please complete, sign and return this form as soon as possible for the above mentioned action. Please indicate whether your agency has a permit or approval or has comments on the proposed action and return **no later than March 18, 2016** to: Karen Terbush, Environmental Analyst 2, Environmental Management Bureau at the address below, or e-mail to: Karen.Terbush@parks.ny.gov, or fax to: 518-474-7013.

| Agency:                                                                                                        |
|----------------------------------------------------------------------------------------------------------------|
| Name of responsible person: (please print)                                                                     |
| Concur with New York State Office of Parks, Recreation and Historic Preservation acting as Lead Agency? Yes No |
| Permit or Approval Required? Yes No                                                                            |
| If yes, Nature of permit or approval required:                                                                 |
|                                                                                                                |

Additional Comments:

#### Full Environmental Assessment Form Part 1 - Project and Setting

#### **Instructions for Completing Part 1**

**Part 1 is to be completed by the applicant or project sponsor.** Responses become part of the application for approval or funding, are subject to public review, and may be subject to further verification.

Complete Part 1 based on information currently available. If additional research or investigation would be needed to fully respond to any item, please answer as thoroughly as possible based on current information; indicate whether missing information does not exist, or is not reasonably available to the sponsor; and, when possible, generally describe work or studies which would be necessary to update or fully develop that information.

Applicants/sponsors must complete all items in Sections A & B. In Sections C, D & E, most items contain an initial question that must be answered either "Yes" or "No". If the answer to the initial question is "Yes", complete the sub-questions that follow. If the answer to the initial question is "No", proceed to the next question. Section F allows the project sponsor to identify and attach any additional information. Section G requires the name and signature of the project sponsor to verify that the information contained in Part 1 is accurate and complete.

#### A. Project and Sponsor Information.

| Name of Action or Project:                                          |            |           |
|---------------------------------------------------------------------|------------|-----------|
|                                                                     |            |           |
| Project Location (describe, and attach a general location map):     |            |           |
|                                                                     |            |           |
|                                                                     |            |           |
| Brief Description of Proposed Action (include purpose or need):     |            |           |
|                                                                     |            |           |
|                                                                     |            |           |
|                                                                     |            |           |
|                                                                     |            |           |
|                                                                     |            |           |
|                                                                     |            |           |
|                                                                     |            |           |
|                                                                     |            |           |
|                                                                     |            |           |
| Name of Applicant/Sponsor:                                          | Telephone: |           |
| Tunic of Applicant Sponsor.                                         |            |           |
|                                                                     | E-Mail:    |           |
| Address:                                                            |            |           |
| Addicss.                                                            |            |           |
| City/PO:                                                            | State:     | Zip Code: |
| City/1 O.                                                           | State.     | Zip code. |
| Project Contact (if not same as sponsor; give name and title/role): | Telephone: |           |
| Troject Contact (ii not same as sponsor, grit name and track role). |            |           |
|                                                                     | E-Mail:    |           |
| Address:                                                            | L          |           |
| Audicos.                                                            |            |           |
| CI. TO                                                              | Lac        | 7' 0 1    |
| City/PO:                                                            | State:     | Zip Code: |
|                                                                     |            |           |
| Property Owner (if not same as sponsor):                            | Telephone: |           |
|                                                                     | E-Mail:    |           |
|                                                                     | L-Man.     |           |
| Address:                                                            |            |           |
|                                                                     |            |           |
| City/PO:                                                            | State:     | Zip Code: |
|                                                                     |            | _         |

#### **B.** Government Approvals

| B. Government Approvals, Funding, or Sporassistance.)                                                                      | nsorship. ("Funding" includes grants, loans, tax                                                                                              | relief, and any other    | forms of financial       |
|----------------------------------------------------------------------------------------------------------------------------|-----------------------------------------------------------------------------------------------------------------------------------------------|--------------------------|--------------------------|
| <b>Government Entity</b>                                                                                                   | If Yes: Identify Agency and Approval(s) Required                                                                                              | Application (Actual or p |                          |
| a. City Council, Town Board, ☐ Yes ☐ No or Village Board of Trustees                                                       |                                                                                                                                               |                          |                          |
| b. City, Town or Village ☐ Yes ☐ No<br>Planning Board or Commission                                                        |                                                                                                                                               |                          |                          |
| c. City Council, Town or ☐ Yes ☐ No Village Zoning Board of Appeals                                                        |                                                                                                                                               |                          |                          |
| d. Other local agencies □ Yes □ No                                                                                         |                                                                                                                                               |                          |                          |
| e. County agencies □ Yes □ No                                                                                              |                                                                                                                                               |                          |                          |
| f. Regional agencies □ Yes □ No                                                                                            |                                                                                                                                               |                          |                          |
| g. State agencies □ Yes □ No                                                                                               |                                                                                                                                               |                          |                          |
| h. Federal agencies □ Yes □ No                                                                                             |                                                                                                                                               |                          |                          |
| <ul><li>i. Coastal Resources.</li><li>i. Is the project site within a Coastal Area, or</li></ul>                           | or the waterfront area of a Designated Inland Wat                                                                                             | terway?                  | □ Yes □ No               |
| <ul><li>ii. Is the project site located in a community</li><li>iii. Is the project site within a Coastal Erosion</li></ul> | with an approved Local Waterfront Revitalization Hazard Area?                                                                                 | on Program?              | □ Yes □ No<br>□ Yes □ No |
| C. Planning and Zoning                                                                                                     |                                                                                                                                               |                          |                          |
| C.1. Planning and zoning actions.                                                                                          |                                                                                                                                               |                          |                          |
| only approval(s) which must be granted to enab  • If Yes, complete sections C, F and G.                                    | mendment of a plan, local law, ordinance, rule or<br>ole the proposed action to proceed?<br>nplete all remaining sections and questions in Pa |                          | □ Yes □ No               |
| C.2. Adopted land use plans.                                                                                               | · · · · · · · · · · · · · · · · · · ·                                                                                                         |                          |                          |
| a. Do any municipally- adopted (city, town, vil where the proposed action would be located?                                | lage or county) comprehensive land use plan(s) i                                                                                              | nclude the site          | □ Yes □ No               |
|                                                                                                                            | ecific recommendations for the site where the pro-                                                                                            | oposed action            | □ Yes □ No               |
|                                                                                                                            | ocal or regional special planning district (for exa<br>ated State or Federal heritage area; watershed ma                                      |                          | □ Yes □ No               |
| c. Is the proposed action located wholly or part or an adopted municipal farmland protection If Yes, identify the plan(s): | ially within an area listed in an adopted municipan plan?                                                                                     | al open space plan,      | □ Yes □ No               |
|                                                                                                                            |                                                                                                                                               |                          |                          |

| C.3. Zoning                                                                                                                                                                                                       |                           |
|-------------------------------------------------------------------------------------------------------------------------------------------------------------------------------------------------------------------|---------------------------|
| a. Is the site of the proposed action located in a municipality with an adopted zoning law or ordinance. If Yes, what is the zoning classification(s) including any applicable overlay district?                  | □ Yes □ No                |
|                                                                                                                                                                                                                   |                           |
| b. Is the use permitted or allowed by a special or conditional use permit?                                                                                                                                        | □ Yes □ No                |
| c. Is a zoning change requested as part of the proposed action?                                                                                                                                                   | □ Yes □ No                |
| If Yes,  i. What is the proposed new zoning for the site?                                                                                                                                                         |                           |
| C.4. Existing community services.                                                                                                                                                                                 |                           |
| a. In what school district is the project site located?                                                                                                                                                           |                           |
| b. What police or other public protection forces serve the project site?                                                                                                                                          |                           |
| c. Which fire protection and emergency medical services serve the project site?                                                                                                                                   |                           |
| d. What parks serve the project site?                                                                                                                                                                             |                           |
|                                                                                                                                                                                                                   |                           |
| D. Project Details                                                                                                                                                                                                |                           |
| D.1. Proposed and Potential Development                                                                                                                                                                           |                           |
| a. What is the general nature of the proposed action (e.g., residential, industrial, commercial, recreational; if mixed components)?                                                                              | l, include all            |
| b. a. Total acreage of the site of the proposed action? acres                                                                                                                                                     |                           |
| b. Total acreage to be physically disturbed? acres c. Total acreage (project site and any contiguous properties) owned                                                                                            |                           |
| or controlled by the applicant or project sponsor? acres                                                                                                                                                          |                           |
| c. Is the proposed action an expansion of an existing project or use?  i. If Yes, what is the approximate percentage of the proposed expansion and identify the units (e.g., acres, miles, square feet)? % Units: | ☐ Yes ☐ No housing units, |
| square feet)? % Units:  d. Is the proposed action a subdivision, or does it include a subdivision?                                                                                                                | □ Yes □ No                |
| If Yes,  i. Purpose or type of subdivision? (e.g., residential, industrial, commercial; if mixed, specify types)                                                                                                  |                           |
| ii. Is a cluster/conservation layout proposed?                                                                                                                                                                    | □ Yes □ No                |
| <ul><li>iii. Number of lots proposed?</li><li>iv. Minimum and maximum proposed lot sizes? Minimum Maximum</li></ul>                                                                                               |                           |
| <ul><li>e. Will proposed action be constructed in multiple phases?</li><li>i. If No, anticipated period of construction: months</li></ul>                                                                         | □ Yes □ No                |
| <ul><li>ii. If Yes:</li><li>Total number of phases anticipated</li></ul>                                                                                                                                          |                           |
| Anticipated commencement date of phase 1 (including demolition) month year                                                                                                                                        |                           |
| <ul> <li>Anticipated completion date of final phase</li> <li>Generally describe connections or relationships among phases, including any contingencies where progre</li> </ul>                                    | es of one phase may       |
| determine timing or duration of future phases:                                                                                                                                                                    |                           |
|                                                                                                                                                                                                                   |                           |

|                      | t include new resid                   |                      |                        |                                                                             | □ Yes □ No         |
|----------------------|---------------------------------------|----------------------|------------------------|-----------------------------------------------------------------------------|--------------------|
| If Yes, show num     | bers of units propo                   |                      |                        |                                                                             |                    |
|                      | One Family                            | Two Family           | Three Family           | Multiple Family (four or more)                                              |                    |
| Initial Phase        |                                       |                      |                        |                                                                             |                    |
| At completion        |                                       |                      |                        |                                                                             |                    |
| of all phases        |                                       |                      |                        | - <del></del> -                                                             |                    |
| D 4                  | 1 1 1                                 | • • • •              | 1                      | 1                                                                           | - 77 - 77          |
|                      | osed action include                   | new non-residentia   | al construction (inclu | iding expansions)?                                                          | □ Yes □ No         |
| If Yes,              | of structures                         |                      |                        |                                                                             |                    |
| ii Dimensions (      | in feet) of largest p                 | ronosed structure:   | height                 | width; andlength                                                            |                    |
| iii. Approximate     | extent of building s                  | space to be heated   | or cooled:             | square feet                                                                 |                    |
|                      |                                       |                      |                        | I result in the impoundment of any                                          | □ Yes □ No         |
|                      |                                       |                      |                        | goon or other storage?                                                      | ⊔ res ⊔ No         |
| If Yes,              | s creation of a water                 | r suppry, reservoir, | , pond, take, waste ia | igoon of other storage:                                                     |                    |
|                      | e impoundment:                        |                      |                        |                                                                             |                    |
| ii. If a water imp   | e impoundment:<br>oundment, the princ | cipal source of the  | water:                 | ☐ Ground water ☐ Surface water stream                                       | s □ Other specify: |
|                      | , <b>1</b>                            | ·                    |                        |                                                                             |                    |
| iii. If other than w | vater, identify the ty                | pe of impounded/     | contained liquids and  | d their source.                                                             |                    |
| iv. Approximate      | size of the proposed                  | d impoundment.       | Volume:                | million gallons; surface area:                                              | acres              |
| v. Dimensions o      | f the proposed dam                    | or impounding str    | ucture:                | height; length                                                              |                    |
|                      |                                       |                      |                        | ructure (e.g., earth fill, rock, wood, conc                                 | rete):             |
|                      |                                       |                      |                        |                                                                             |                    |
| D.2. Project Op      | erations                              |                      |                        |                                                                             |                    |
|                      |                                       |                      | ning on Anadaina d     | i                                                                           | D Vas D Na         |
|                      |                                       |                      |                        | uring construction, operations, or both? or foundations where all excavated | □ Yes □ No         |
| materials will r     |                                       | mon, grading or in   | stanation of utilities | or foundations where all excavated                                          |                    |
| If Yes:              | chiam onsite)                         |                      |                        |                                                                             |                    |
|                      | rnose of the excava                   | ntion or dredging?   |                        |                                                                             |                    |
|                      |                                       |                      |                        | be removed from the site?                                                   | -                  |
|                      |                                       |                      |                        |                                                                             |                    |
|                      | nat duration of time                  |                      |                        |                                                                             |                    |
|                      |                                       |                      |                        | ged, and plans to use, manage or dispose                                    | of them.           |
|                      |                                       |                      |                        |                                                                             |                    |
| iv. Will there be    | onsite dewatering of                  | or processing of ex  | cavated materials?     |                                                                             | □ Yes □ No         |
|                      |                                       |                      |                        |                                                                             |                    |
| v What is the to     | atal area to be dredg                 | ed or excavated?     |                        | _acres                                                                      |                    |
| vi What is the m     | nai arca to be tircug                 | worked at any one    | time?                  | acres                                                                       |                    |
|                      |                                       | •                    |                        | teres                                                                       |                    |
|                      | avation require blast                 |                      | n dreaging.            | icct                                                                        | □ Yes □ No         |
|                      |                                       |                      |                        |                                                                             |                    |
|                      |                                       |                      |                        |                                                                             |                    |
|                      |                                       |                      |                        |                                                                             |                    |
|                      |                                       |                      |                        |                                                                             |                    |
|                      |                                       |                      |                        | crease in size of, or encroachment                                          | □ Yes □ No         |
| •                    | ng wetland, waterb                    | ody, shoreline, bea  | ch or adjacent area?   |                                                                             |                    |
| If Yes:              | .1 1                                  | 1.1 11.              | CC 4 1 /1              |                                                                             |                    |
|                      |                                       |                      |                        | vater index number, wetland map number                                      |                    |
| description):        |                                       |                      |                        |                                                                             |                    |
|                      |                                       |                      |                        |                                                                             |                    |

| ii. Describe how the proposed action would affect that waterbody or wetland, e.g. excavation, fill, place alteration of channels, banks and shorelines. Indicate extent of activities, alterations and additions in |            |
|---------------------------------------------------------------------------------------------------------------------------------------------------------------------------------------------------------------------|------------|
| iii. Will proposed action cause or result in disturbance to bottom sediments?  If Yes, describe:                                                                                                                    | □ Yes □ No |
| iv. Will proposed action cause or result in the destruction or removal of aquatic vegetation?                                                                                                                       | □ Yes □ No |
| If Yes:                                                                                                                                                                                                             |            |
| <ul> <li>acres of aquatic vegetation proposed to be removed:</li> <li>expected acreage of aquatic vegetation remaining after project completion:</li> </ul>                                                         |            |
| <ul> <li>expected acreage of aquatic vegetation remaining after project completion.</li> <li>purpose of proposed removal (e.g. beach clearing, invasive species control, boat access):</li> </ul>                   |            |
| purpose of proposed removal (e.g. seath elearing, invasive species control, sout access).                                                                                                                           |            |
| proposed method of plant removal:                                                                                                                                                                                   |            |
| if chemical/herbicide treatment will be used, specify product(s):                                                                                                                                                   |            |
| v. Describe any proposed reclamation/mitigation following disturbance:                                                                                                                                              |            |
| e. Will the proposed action use, or create a new demand for water?                                                                                                                                                  | □ Yes □ No |
| f Yes:                                                                                                                                                                                                              | □ 165 □ NO |
| i. Total anticipated water usage/demand per day: gallons/day                                                                                                                                                        |            |
| ii. Will the proposed action obtain water from an existing public water supply?                                                                                                                                     | □ Yes □ No |
| f Yes:                                                                                                                                                                                                              |            |
| Name of district or service area:                                                                                                                                                                                   |            |
| • Does the existing public water supply have capacity to serve the proposal?                                                                                                                                        | □ Yes □ No |
| • Is the project site in the existing district?                                                                                                                                                                     | □ Yes □ No |
| • Is expansion of the district needed?                                                                                                                                                                              | □ Yes □ No |
| Do existing lines serve the project site?  Will line actuation within an artistic district he accessor to conclust the arcise to                                                                                    | □ Yes □ No |
| ii. Will line extension within an existing district be necessary to supply the project? Yes:                                                                                                                        | □ Yes □ No |
| Describe extensions or capacity expansions proposed to serve this project:                                                                                                                                          |            |
| Source(s) of supply for the district:                                                                                                                                                                               |            |
| <i>iv</i> . Is a new water supply district or service area proposed to be formed to serve the project site? f, Yes:                                                                                                 | □ Yes □ No |
| Applicant/sponsor for new district:                                                                                                                                                                                 |            |
| Date application submitted or anticipated:                                                                                                                                                                          |            |
| 1 ' ' 11'                                                                                                                                                                                                           |            |
| v. If a public water supply will not be used, describe plans to provide water supply for the project:                                                                                                               |            |
| vi. If water supply will be from wells (public or private), maximum pumping capacity: gallons                                                                                                                       | /minute.   |
| . Will the proposed action generate liquid wastes?                                                                                                                                                                  | □ Yes □ No |
| f Yes:                                                                                                                                                                                                              |            |
| i. Total anticipated liquid waste generation per day: gallons/day                                                                                                                                                   |            |
| ii. Nature of liquid wastes to be generated (e.g., sanitary wastewater, industrial; if combination, describ                                                                                                         |            |
| approximate volumes or proportions of each):                                                                                                                                                                        |            |
| ii. Will the proposed action use any existing public wastewater treatment facilities?  If Yes:                                                                                                                      | □ Yes □ No |
| <ul> <li>Name of wastewater treatment plant to be used:</li> <li>Name of district:</li> </ul>                                                                                                                       |            |
| Does the existing wastewater treatment plant have capacity to serve the project?                                                                                                                                    | □ Yes □ No |
| • Is the project site in the existing district?                                                                                                                                                                     | □ Yes □ No |
| • Is expansion of the district needed?                                                                                                                                                                              | □ Yes □ No |

| Do existing sewer lines serve the project site?                                                                                                                                       | □ Yes □ No                 |
|---------------------------------------------------------------------------------------------------------------------------------------------------------------------------------------|----------------------------|
| Will line extension within an existing district be necessary to serve the project?                                                                                                    | □ Yes □ No                 |
| If Yes:                                                                                                                                                                               |                            |
| Describe extensions or capacity expansions proposed to serve this project:                                                                                                            |                            |
|                                                                                                                                                                                       |                            |
| <i>iv.</i> Will a new wastewater (sewage) treatment district be formed to serve the project site?                                                                                     | □ Yes □ No                 |
| If Yes:                                                                                                                                                                               | _ 105 _ 110                |
| Applicant/sponsor for new district:                                                                                                                                                   |                            |
| Date application submitted or anticipated:                                                                                                                                            |                            |
| What is the receiving water for the wastewater discharge?                                                                                                                             |                            |
| v. If public facilities will not be used, describe plans to provide wastewater treatment for the project, including spec                                                              | ifying proposed            |
| receiving water (name and classification if surface discharge, or describe subsurface disposal plans):                                                                                |                            |
| vi. Describe any plans or designs to capture, recycle or reuse liquid waste:                                                                                                          |                            |
|                                                                                                                                                                                       |                            |
| e. Will the proposed action disturb more than one acre and create stormwater runoff, either from new point                                                                            | □ Yes □ No                 |
| sources (i.e. ditches, pipes, swales, curbs, gutters or other concentrated flows of stormwater) or non-point                                                                          |                            |
| source (i.e. sheet flow) during construction or post construction?                                                                                                                    |                            |
| If Yes:                                                                                                                                                                               |                            |
| <ul><li>i. How much impervious surface will the project create in relation to total size of project parcel?</li><li>Square feet or acres (impervious surface)</li></ul>               |                            |
| Square feet or acres (parcel size)                                                                                                                                                    |                            |
| ii. Describe types of new point sources.                                                                                                                                              |                            |
|                                                                                                                                                                                       |                            |
| iii. Where will the stormwater runoff be directed (i.e. on-site stormwater management facility/structures, adjacent p groundwater, on-site surface water or off-site surface waters)? | roperties,                 |
| If to surface waters, identify receiving water bodies or wetlands:                                                                                                                    |                            |
| - It to surface waters, rachary receiving water boards of wedands.                                                                                                                    |                            |
| Will stormwater runoff flow to adjacent properties?                                                                                                                                   | □ Yes □ No                 |
| <i>iv.</i> Does proposed plan minimize impervious surfaces, use pervious materials or collect and re-use stormwater?                                                                  | $\square$ Yes $\square$ No |
| f. Does the proposed action include, or will it use on-site, one or more sources of air emissions, including fuel                                                                     | □ Yes □ No                 |
| combustion, waste incineration, or other processes or operations?                                                                                                                     |                            |
| If Yes, identify:                                                                                                                                                                     |                            |
| i. Mobile sources during project operations (e.g., heavy equipment, fleet or delivery vehicles)                                                                                       |                            |
| ii. Stationary sources during construction (e.g., power generation, structural heating, batch plant, crushers)                                                                        |                            |
| iii. Stationary sources during operations (e.g., process emissions, large boilers, electric generation)                                                                               |                            |
| g. Will any air emission sources named in D.2.f (above), require a NY State Air Registration, Air Facility Permit,                                                                    | □ Yes □ No                 |
| or Federal Clean Air Act Title IV or Title V Permit?                                                                                                                                  |                            |
| If Yes:                                                                                                                                                                               |                            |
| i. Is the project site located in an Air quality non-attainment area? (Area routinely or periodically fails to meet                                                                   | □ Yes □ No                 |
| ambient air quality standards for all or some parts of the year)  ii In addition to emissions as calculated in the application, the project will generate:                            |                            |
| <ul> <li>ii. In addition to emissions as calculated in the application, the project will generate:</li> <li>Tons/year (short tons) of Carbon Dioxide (CO<sub>2</sub>)</li> </ul>      |                            |
| Tons/year (short tons) of Carbon Dioxide (CO <sub>2</sub> )  Tons/year (short tons) of Nitrous Oxide (N <sub>2</sub> O)                                                               |                            |
| •Tons/year (short tons) of Perfluorocarbons (PFCs)                                                                                                                                    |                            |
| •Tons/year (short tons) of Territorocarbons (TTCs) •Tons/year (short tons) of Sulfur Hexafluoride (SF <sub>6</sub> )                                                                  |                            |
| Tons/year (short tons) of Carbon Dioxide equivalent of Hydroflourocarbons (HFCs)                                                                                                      |                            |
| Tons/year (short tons) of Hazardous Air Pollutants (HAPs)                                                                                                                             |                            |

| h. Will the proposed action generate or emit methane (includ landfills, composting facilities)?  If Yes:                                                                                                                                                                                    | ling, but not limited to, sewage treatment plants,                                                                          | □ Yes □ No                       |
|---------------------------------------------------------------------------------------------------------------------------------------------------------------------------------------------------------------------------------------------------------------------------------------------|-----------------------------------------------------------------------------------------------------------------------------|----------------------------------|
| <ul><li>i. Estimate methane generation in tons/year (metric):</li><li>ii. Describe any methane capture, control or elimination mean electricity, flaring):</li></ul>                                                                                                                        | asures included in project design (e.g., combustion to ge                                                                   | enerate heat or                  |
| Will the proposed action result in the release of air pollutar quarry or landfill operations?  If Yes: Describe operations and nature of emissions (e.g., die)                                                                                                                              |                                                                                                                             | □ Yes □ No                       |
| j. Will the proposed action result in a substantial increase in a new demand for transportation facilities or services?  If Yes:  i. When is the peak traffic expected (Check all that apply):  □ Randomly between hours of to                                                              | ☐ Morning ☐ Evening ☐ Weekend<br>                                                                                           | □ Yes □ No                       |
| iv. Does the proposed action include any shared use parking v. If the proposed action includes any modification of exist                                                                                                                                                                    | g?                                                                                                                          | $\square$ Yes $\square$ No       |
| <ul><li>vi. Are public/private transportation service(s) or facilities a vii Will the proposed action include access to public transpo or other alternative fueled vehicles?</li><li>viii. Will the proposed action include plans for pedestrian or pedestrian or bicycle routes?</li></ul> | ortation or accommodations for use of hybrid, electric                                                                      | □ Yes □ No □ Yes □ No □ Yes □ No |
| <ul> <li>k. Will the proposed action (for commercial or industrial profor energy?</li> <li>If Yes: <ul> <li>i. Estimate annual electricity demand during operation of the</li> </ul> </li> </ul>                                                                                            |                                                                                                                             | □ Yes □ No                       |
| <ul><li>ii. Anticipated sources/suppliers of electricity for the project other):</li></ul>                                                                                                                                                                                                  | t (e.g., on-site combustion, on-site renewable, via grid/lo                                                                 | ocal utility, or                 |
| iii. Will the proposed action require a new, or an upgrade to,                                                                                                                                                                                                                              | an existing substation?                                                                                                     | □ Yes □ No                       |
| Hours of operation. Answer all items which apply.     i. During Construction:                                                                                                                                                                                                               | <ul> <li>ii. During Operations:</li> <li>Monday - Friday:</li> <li>Saturday:</li> <li>Sunday:</li> <li>Holidays:</li> </ul> |                                  |

| m. Will the proposed action produce noise that will exceed existing ambient noise levels during construction,                                                  | □ Yes □ No   |
|----------------------------------------------------------------------------------------------------------------------------------------------------------------|--------------|
| operation, or both? If yes:                                                                                                                                    |              |
| i. Provide details including sources, time of day and duration:                                                                                                |              |
|                                                                                                                                                                | <del>-</del> |
| ii. Will proposed action remove existing natural barriers that could act as a noise barrier or screen?                                                         | □ Yes □ No   |
| Describe:                                                                                                                                                      |              |
|                                                                                                                                                                |              |
| n Will the proposed action have outdoor lighting? If yes:                                                                                                      | □ Yes □ No   |
| <ul><li>i. Describe source(s), location(s), height of fixture(s), direction/aim, and proximity to nearest occupied structures:</li></ul>                       |              |
|                                                                                                                                                                |              |
| <i>ii.</i> Will proposed action remove existing natural barriers that could act as a light barrier or screen?                                                  | □ Yes □ No   |
| Describe:                                                                                                                                                      |              |
|                                                                                                                                                                |              |
| o. Does the proposed action have the potential to produce odors for more than one hour per day?                                                                | □ Yes □ No   |
| If Yes, describe possible sources, potential frequency and duration of odor emissions, and proximity to nearest                                                |              |
| occupied structures:                                                                                                                                           | <u> </u>     |
|                                                                                                                                                                |              |
| p. Will the proposed action include any bulk storage of petroleum (combined capacity of over 1,100 gallons)                                                    | □ Yes □ No   |
| or chemical products 185 gallons in above ground storage or any amount in underground storage?                                                                 | □ Tes □ No   |
| If Yes:                                                                                                                                                        |              |
| <ul><li>i. Product(s) to be stored</li><li>ii. Volume(s) per unit time (e.g., month, year)</li></ul>                                                           |              |
| iii. Generally describe proposed storage facilities: (e.g., month, year)                                                                                       |              |
|                                                                                                                                                                |              |
| q. Will the proposed action (commercial, industrial and recreational projects only) use pesticides (i.e., herbicides,                                          | □ Yes □ No   |
| insecticides) during construction or operation?                                                                                                                |              |
| <ul><li>If Yes:</li><li>i. Describe proposed treatment(s):</li></ul>                                                                                           |              |
|                                                                                                                                                                |              |
|                                                                                                                                                                |              |
|                                                                                                                                                                |              |
| ii. Will the proposed action use Integrated Pest Management Practices?                                                                                         | □ Yes □ No   |
| r. Will the proposed action (commercial or industrial projects only) involve or require the management or disposal                                             | □ Yes □ No   |
| of solid waste (excluding hazardous materials)? If Yes:                                                                                                        |              |
| <i>i.</i> Describe any solid waste(s) to be generated during construction or operation of the facility:                                                        |              |
| • Construction: tons per (unit of time)                                                                                                                        |              |
| • Operation : tons per (unit of time)                                                                                                                          |              |
| <ul><li>ii. Describe any proposals for on-site minimization, recycling or reuse of materials to avoid disposal as solid waste:</li><li>Construction:</li></ul> |              |
| Construction.                                                                                                                                                  |              |
| Operation:                                                                                                                                                     |              |
| iii. Proposed disposal methods/facilities for solid waste generated on-site:                                                                                   |              |
| Construction:                                                                                                                                                  |              |
|                                                                                                                                                                |              |
| Operation:                                                                                                                                                     |              |
|                                                                                                                                                                |              |

| s. Does the proposed action include construction or modification of a solid waste management facility?  If Yes:                                                                        |                                 |                               | □ Yes □ No  |
|----------------------------------------------------------------------------------------------------------------------------------------------------------------------------------------|---------------------------------|-------------------------------|-------------|
| i. Type of management or handling of waste proposed for the site (e.g., recycling or transfer station, composting, landfill, or                                                        |                                 |                               |             |
| other disposal activities):  ii. Anticipated rate of disposal/processing:                                                                                                              |                                 |                               |             |
| Tons/month, if transfer or other non-                                                                                                                                                  | combustion/thermal treatmen     | t. or                         |             |
| Tons/hour, if combustion or thermal                                                                                                                                                    |                                 | <b>4,</b> 01                  |             |
| iii. If landfill, anticipated site life:                                                                                                                                               | years                           |                               |             |
| t. Will proposed action at the site involve the commercia waste?                                                                                                                       | l generation, treatment, storag | ge, or disposal of hazardous  | □ Yes □ No  |
| If Yes:                                                                                                                                                                                |                                 |                               |             |
| i. Name(s) of all hazardous wastes or constituents to be                                                                                                                               | e generated, handled or manaş   | ged at facility:              |             |
| <i>ii.</i> Generally describe processes or activities involving                                                                                                                        | hazardous wastes or constitue   | nts:                          |             |
| <ul><li>iii. Specify amount to be handled or generated tons/month</li><li>iv. Describe any proposals for on-site minimization, recycling or reuse of hazardous constituents:</li></ul> |                                 |                               |             |
| v. Will any hazardous wastes be disposed at an existing If Yes: provide name and location of facility:                                                                                 |                                 |                               | □ Yes □ No  |
| if ites, provide fiame and location of facility.                                                                                                                                       |                                 |                               |             |
| If No: describe proposed management of any hazardous                                                                                                                                   | wastes which will not be sent   | to a hazardous waste facility | /:          |
|                                                                                                                                                                                        |                                 |                               |             |
| E. Site and Setting of Proposed Action                                                                                                                                                 |                                 |                               |             |
| E.1. Land uses on and surrounding the project site                                                                                                                                     |                                 |                               |             |
| a. Existing land uses.  i. Check all uses that occur on, adjoining and near the project site.  Urban                                                                                   |                                 |                               |             |
|                                                                                                                                                                                        |                                 |                               |             |
| b. Land uses and covertypes on the project site.                                                                                                                                       |                                 |                               |             |
| Land use or                                                                                                                                                                            | Current                         | Acreage After                 | Change      |
| Covertype                                                                                                                                                                              | Acreage                         | Project Completion            | (Acres +/-) |
| Roads, buildings, and other paved or impervious surfaces                                                                                                                               |                                 |                               |             |
| • Forested                                                                                                                                                                             |                                 |                               |             |
| <ul> <li>Meadows, grasslands or brushlands (non-<br/>agricultural, including abandoned agricultural)</li> </ul>                                                                        |                                 |                               |             |
| Agricultural                                                                                                                                                                           |                                 |                               |             |
| (includes active orchards, field, greenhouse etc.)                                                                                                                                     |                                 |                               |             |
| <ul> <li>Surface water features<br/>(lakes, ponds, streams, rivers, etc.)</li> </ul>                                                                                                   |                                 |                               |             |
| Wetlands (freshwater or tidal)                                                                                                                                                         |                                 |                               |             |
| Non-vegetated (bare rock, earth or fill)                                                                                                                                               |                                 |                               |             |
| Other                                                                                                                                                                                  |                                 |                               |             |
| Describe:                                                                                                                                                                              |                                 |                               |             |
|                                                                                                                                                                                        | İ                               | i l                           |             |

| c. Is the project site presently used by members of the community for public recreation?  i. If Yes: explain:                                                                                                                                                                                                                                                                                                                                                                                                                                                                                                                                                                                                                                                                                                                                 | □ Yes □ No        |
|-----------------------------------------------------------------------------------------------------------------------------------------------------------------------------------------------------------------------------------------------------------------------------------------------------------------------------------------------------------------------------------------------------------------------------------------------------------------------------------------------------------------------------------------------------------------------------------------------------------------------------------------------------------------------------------------------------------------------------------------------------------------------------------------------------------------------------------------------|-------------------|
| d. Are there any facilities serving children, the elderly, people with disabilities (e.g., schools, hospitals, licensed day care centers, or group homes) within 1500 feet of the project site?  If Yes,  i. Identify Facilities:                                                                                                                                                                                                                                                                                                                                                                                                                                                                                                                                                                                                             | □ Yes □ No        |
|                                                                                                                                                                                                                                                                                                                                                                                                                                                                                                                                                                                                                                                                                                                                                                                                                                               |                   |
| Describe anniest site contain on enisting dama                                                                                                                                                                                                                                                                                                                                                                                                                                                                                                                                                                                                                                                                                                                                                                                                | □ Yes □ No        |
| e. Does the project site contain an existing dam?  If Yes:                                                                                                                                                                                                                                                                                                                                                                                                                                                                                                                                                                                                                                                                                                                                                                                    |                   |
| i. Dimensions of the dam and impoundment:                                                                                                                                                                                                                                                                                                                                                                                                                                                                                                                                                                                                                                                                                                                                                                                                     |                   |
| • Dam height: feet                                                                                                                                                                                                                                                                                                                                                                                                                                                                                                                                                                                                                                                                                                                                                                                                                            |                   |
| • Dam length: feet                                                                                                                                                                                                                                                                                                                                                                                                                                                                                                                                                                                                                                                                                                                                                                                                                            |                   |
| • Surface area: acres                                                                                                                                                                                                                                                                                                                                                                                                                                                                                                                                                                                                                                                                                                                                                                                                                         |                   |
| • Volume impounded: gallons OR acre-feet  ii. Dam's existing hazard classification:                                                                                                                                                                                                                                                                                                                                                                                                                                                                                                                                                                                                                                                                                                                                                           |                   |
| iii. Provide date and summarize results of last inspection:                                                                                                                                                                                                                                                                                                                                                                                                                                                                                                                                                                                                                                                                                                                                                                                   |                   |
|                                                                                                                                                                                                                                                                                                                                                                                                                                                                                                                                                                                                                                                                                                                                                                                                                                               |                   |
|                                                                                                                                                                                                                                                                                                                                                                                                                                                                                                                                                                                                                                                                                                                                                                                                                                               |                   |
| f. Has the project site ever been used as a municipal, commercial or industrial solid waste management facility, or does the project site adjoin property which is now, or was at one time, used as a solid waste management fac If Yes:                                                                                                                                                                                                                                                                                                                                                                                                                                                                                                                                                                                                      | □ Yes □ No ility? |
| i. Has the facility been formally closed?                                                                                                                                                                                                                                                                                                                                                                                                                                                                                                                                                                                                                                                                                                                                                                                                     | □ Yes □ No        |
| If yes, cite sources/documentation:                                                                                                                                                                                                                                                                                                                                                                                                                                                                                                                                                                                                                                                                                                                                                                                                           |                   |
| ii. Describe the location of the project site relative to the boundaries of the solid waste management facility:                                                                                                                                                                                                                                                                                                                                                                                                                                                                                                                                                                                                                                                                                                                              |                   |
|                                                                                                                                                                                                                                                                                                                                                                                                                                                                                                                                                                                                                                                                                                                                                                                                                                               |                   |
| iii. Describe any development constraints due to the prior solid waste activities:                                                                                                                                                                                                                                                                                                                                                                                                                                                                                                                                                                                                                                                                                                                                                            |                   |
|                                                                                                                                                                                                                                                                                                                                                                                                                                                                                                                                                                                                                                                                                                                                                                                                                                               |                   |
| g. Have hazardous wastes been generated, treated and/or disposed of at the site, or does the project site adjoin                                                                                                                                                                                                                                                                                                                                                                                                                                                                                                                                                                                                                                                                                                                              | □ Yes □ No        |
| property which is now or was at one time used to commercially treat, store and/or dispose of hazardous waste?                                                                                                                                                                                                                                                                                                                                                                                                                                                                                                                                                                                                                                                                                                                                 |                   |
| property which is now or was at one time used to commercially treat, store and/or dispose of hazardous waste?                                                                                                                                                                                                                                                                                                                                                                                                                                                                                                                                                                                                                                                                                                                                 | red:              |
| property which is now or was at one time used to commercially treat, store and/or dispose of hazardous waste? If Yes:                                                                                                                                                                                                                                                                                                                                                                                                                                                                                                                                                                                                                                                                                                                         | red:              |
| property which is now or was at one time used to commercially treat, store and/or dispose of hazardous waste? If Yes:  i. Describe waste(s) handled and waste management activities, including approximate time when activities occurred.                                                                                                                                                                                                                                                                                                                                                                                                                                                                                                                                                                                                     |                   |
| property which is now or was at one time used to commercially treat, store and/or dispose of hazardous waste? If Yes:  i. Describe waste(s) handled and waste management activities, including approximate time when activities occurred.                                                                                                                                                                                                                                                                                                                                                                                                                                                                                                                                                                                                     | red:  □ Yes □ No  |
| property which is now or was at one time used to commercially treat, store and/or dispose of hazardous waste? If Yes:  i. Describe waste(s) handled and waste management activities, including approximate time when activities occurs the proposed project site, or have any remedial actions been conducted at or adjacent to the proposed site? If Yes:                                                                                                                                                                                                                                                                                                                                                                                                                                                                                    | □ Yes □ No        |
| property which is now or was at one time used to commercially treat, store and/or dispose of hazardous waste? If Yes:  i. Describe waste(s) handled and waste management activities, including approximate time when activities occur  th. Potential contamination history. Has there been a reported spill at the proposed project site, or have any remedial actions been conducted at or adjacent to the proposed site?  If Yes:  i. Is any portion of the site listed on the NYSDEC Spills Incidents database or Environmental Site                                                                                                                                                                                                                                                                                                       |                   |
| property which is now or was at one time used to commercially treat, store and/or dispose of hazardous waste? If Yes:  i. Describe waste(s) handled and waste management activities, including approximate time when activities occur  the Potential contamination history. Has there been a reported spill at the proposed project site, or have any remedial actions been conducted at or adjacent to the proposed site?  If Yes:  i. Is any portion of the site listed on the NYSDEC Spills Incidents database or Environmental Site Remediation database? Check all that apply:                                                                                                                                                                                                                                                           | □ Yes □ No        |
| property which is now or was at one time used to commercially treat, store and/or dispose of hazardous waste? If Yes:  i. Describe waste(s) handled and waste management activities, including approximate time when activities occurred.  h. Potential contamination history. Has there been a reported spill at the proposed project site, or have any remedial actions been conducted at or adjacent to the proposed site?  If Yes:  i. Is any portion of the site listed on the NYSDEC Spills Incidents database or Environmental Site Remediation database? Check all that apply:  □ Yes – Spills Incidents database  Provide DEC ID number(s):                                                                                                                                                                                          | □ Yes □ No        |
| property which is now or was at one time used to commercially treat, store and/or dispose of hazardous waste? If Yes:  i. Describe waste(s) handled and waste management activities, including approximate time when activities occur  th. Potential contamination history. Has there been a reported spill at the proposed project site, or have any remedial actions been conducted at or adjacent to the proposed site?  If Yes:  i. Is any portion of the site listed on the NYSDEC Spills Incidents database or Environmental Site Remediation database? Check all that apply:                                                                                                                                                                                                                                                           | □ Yes □ No        |
| property which is now or was at one time used to commercially treat, store and/or dispose of hazardous waste? If Yes:  i. Describe waste(s) handled and waste management activities, including approximate time when activities occurred.  h. Potential contamination history. Has there been a reported spill at the proposed project site, or have any remedial actions been conducted at or adjacent to the proposed site?  If Yes:  i. Is any portion of the site listed on the NYSDEC Spills Incidents database or Environmental Site Remediation database? Check all that apply:    Yes - Spills Incidents database                                                                                                                                                                                                                     | □ Yes □ No        |
| property which is now or was at one time used to commercially treat, store and/or dispose of hazardous waste? If Yes:  i. Describe waste(s) handled and waste management activities, including approximate time when activities occurs to the proposed state of the proposed project site, or have any remedial actions been conducted at or adjacent to the proposed site? If Yes:  i. Is any portion of the site listed on the NYSDEC Spills Incidents database or Environmental Site Remediation database? Check all that apply:  Yes - Spills Incidents database  Provide DEC ID number(s):  Provide DEC ID number(s):  Neither database  ii. If site has been subject of RCRA corrective activities, describe control measures:  iii. Is the project within 2000 feet of any site in the NYSDEC Environmental Site Remediation database? | □ Yes □ No        |
| property which is now or was at one time used to commercially treat, store and/or dispose of hazardous waste? If Yes:  i. Describe waste(s) handled and waste management activities, including approximate time when activities occurs.  h. Potential contamination history. Has there been a reported spill at the proposed project site, or have any remedial actions been conducted at or adjacent to the proposed site?  If Yes:  i. Is any portion of the site listed on the NYSDEC Spills Incidents database or Environmental Site Remediation database? Check all that apply:  Yes – Spills Incidents database Provide DEC ID number(s):  Yes – Environmental Site Remediation database Neither database  ii. If site has been subject of RCRA corrective activities, describe control measures:                                       | □ Yes □ No        |

| v. Is the project site subject to an institutional control limiting property uses?                                                       |                     | □ Yes □ No                            |
|------------------------------------------------------------------------------------------------------------------------------------------|---------------------|---------------------------------------|
| If yes, DEC site ID number:                                                                                                              |                     |                                       |
| Describe the type of institutional control (e.g., deed restriction or easement):      Describe any year limitations:                     |                     |                                       |
| <ul> <li>Describe any use limitations:</li></ul>                                                                                         |                     |                                       |
| Will the project affect the institutional or engineering controls in place?                                                              |                     | □ Yes □ No                            |
| Explain:                                                                                                                                 |                     |                                       |
| Expiani.                                                                                                                                 |                     |                                       |
|                                                                                                                                          |                     |                                       |
| E.2. Natural Resources On or Near Project Site                                                                                           |                     |                                       |
| a. What is the average depth to bedrock on the project site?                                                                             | feet                |                                       |
| b. Are there bedrock outcroppings on the project site?                                                                                   |                     | □ Yes □ No                            |
| If Yes, what proportion of the site is comprised of bedrock outcroppings?                                                                | %                   |                                       |
|                                                                                                                                          |                     |                                       |
| c. Predominant soil type(s) present on project site:                                                                                     | %                   |                                       |
|                                                                                                                                          | %                   |                                       |
|                                                                                                                                          | ,,                  |                                       |
| d. What is the average depth to the water table on the project site? Average:fe                                                          | eet                 |                                       |
| e. Drainage status of project site soils:   Well Drained:   "% of site                                                                   |                     |                                       |
| □ Moderately Well Drained:% of site                                                                                                      |                     |                                       |
| □ Poorly Drained% of site                                                                                                                |                     |                                       |
| f. Approximate proportion of proposed action site with slopes: □ 0-10%:                                                                  | % of site           |                                       |
| □ 10-15%:                                                                                                                                | % of site           |                                       |
| □ 15% or greater:                                                                                                                        | % of site           |                                       |
| g. Are there any unique geologic features on the project site?  If Yes, describe:                                                        |                     | □ Yes □ No                            |
| <u></u>                                                                                                                                  |                     |                                       |
| h. Surface water features.                                                                                                               |                     |                                       |
| i. Does any portion of the project site contain wetlands or other waterbodies (including str                                             | eams, rivers,       | $\square$ Yes $\square$ No            |
| ponds or lakes)?                                                                                                                         |                     | □ Yes □ No                            |
| ii. Do any wetlands or other waterbodies adjoin the project site?                                                                        |                     |                                       |
| If Yes to either <i>i</i> or <i>ii</i> , continue. If No, skip to E.2.i.                                                                 |                     |                                       |
| <i>iii.</i> Are any of the wetlands or waterbodies within or adjoining the project site regulated by any federal, state or local agency? |                     |                                       |
| <i>iv.</i> For each identified regulated wetland and waterbody on the project site, provide the fol                                      | lowing information. |                                       |
| Streams: Name                                                                                                                            | _                   |                                       |
| Lakes or Ponds: Name                                                                                                                     |                     |                                       |
| • Wetlands: Name                                                                                                                         | Approximate Size    |                                       |
| <ul> <li>Wetland No. (if regulated by DEC)</li> </ul>                                                                                    |                     |                                       |
| v. Are any of the above water bodies listed in the most recent compilation of NYS water q                                                | uality-impaired     | $\square$ Yes $\square$ No            |
| waterbodies?                                                                                                                             |                     |                                       |
| If yes, name of impaired water body/bodies and basis for listing as impaired:                                                            |                     |                                       |
|                                                                                                                                          |                     |                                       |
| i. Is the project site in a designated Floodway?                                                                                         |                     | □ Yes □ No                            |
| j. Is the project site in the 100 year Floodplain?                                                                                       |                     | □ Yes □ No                            |
| k. Is the project site in the 500 year Floodplain?                                                                                       |                     | □ Yes □ No                            |
| l. Is the project site located over, or immediately adjoining, a primary, principal or sole sou If Yes:                                  | rce aquifer?        | □ Yes □ No                            |
| i. Name of aquifer:                                                                                                                      |                     |                                       |
|                                                                                                                                          |                     | · · · · · · · · · · · · · · · · · · · |

| m. Identify the predominant wildlife species that occupy                                                                                                                                                                                                                                                                                                                                                                                                                                                                                                                                                                                                                                                                                                                                                                                                                                                                                                                                                                                                                                                                                                                                                                                                                                                                                                                                                                                                                                                                                                                                                                                                                                                                                                                                                                                                                                                                                                                                                                                                                                                                       | or use the project site:                  |                            |  |
|--------------------------------------------------------------------------------------------------------------------------------------------------------------------------------------------------------------------------------------------------------------------------------------------------------------------------------------------------------------------------------------------------------------------------------------------------------------------------------------------------------------------------------------------------------------------------------------------------------------------------------------------------------------------------------------------------------------------------------------------------------------------------------------------------------------------------------------------------------------------------------------------------------------------------------------------------------------------------------------------------------------------------------------------------------------------------------------------------------------------------------------------------------------------------------------------------------------------------------------------------------------------------------------------------------------------------------------------------------------------------------------------------------------------------------------------------------------------------------------------------------------------------------------------------------------------------------------------------------------------------------------------------------------------------------------------------------------------------------------------------------------------------------------------------------------------------------------------------------------------------------------------------------------------------------------------------------------------------------------------------------------------------------------------------------------------------------------------------------------------------------|-------------------------------------------|----------------------------|--|
|                                                                                                                                                                                                                                                                                                                                                                                                                                                                                                                                                                                                                                                                                                                                                                                                                                                                                                                                                                                                                                                                                                                                                                                                                                                                                                                                                                                                                                                                                                                                                                                                                                                                                                                                                                                                                                                                                                                                                                                                                                                                                                                                |                                           |                            |  |
| n. Does the project site contain a designated significant r If Yes:  i. Describe the habitat/community (composition, function)                                                                                                                                                                                                                                                                                                                                                                                                                                                                                                                                                                                                                                                                                                                                                                                                                                                                                                                                                                                                                                                                                                                                                                                                                                                                                                                                                                                                                                                                                                                                                                                                                                                                                                                                                                                                                                                                                                                                                                                                 | ·                                         | □ Yes □ No                 |  |
| <ul> <li>ii. Source(s) of description or evaluation:</li> <li>iii. Extent of community/habitat:</li> <li>Currently:</li> <li>Following completion of project as proposed:</li> <li>Gain or loss (indicate + or -):</li> </ul>                                                                                                                                                                                                                                                                                                                                                                                                                                                                                                                                                                                                                                                                                                                                                                                                                                                                                                                                                                                                                                                                                                                                                                                                                                                                                                                                                                                                                                                                                                                                                                                                                                                                                                                                                                                                                                                                                                  | acres acres acres                         |                            |  |
| o. Does project site contain any species of plant or animal that is listed by the federal government or NYS as Per Position Properties of Plant or animal that is listed by the federal government or NYS as Properties Prop |                                           |                            |  |
| p. Does the project site contain any species of plant or a special concern?                                                                                                                                                                                                                                                                                                                                                                                                                                                                                                                                                                                                                                                                                                                                                                                                                                                                                                                                                                                                                                                                                                                                                                                                                                                                                                                                                                                                                                                                                                                                                                                                                                                                                                                                                                                                                                                                                                                                                                                                                                                    | nimal that is listed by NYS as rare, or a | as a species of □ Yes □ No |  |
| q. Is the project site or adjoining area currently used for If yes, give a brief description of how the proposed actio                                                                                                                                                                                                                                                                                                                                                                                                                                                                                                                                                                                                                                                                                                                                                                                                                                                                                                                                                                                                                                                                                                                                                                                                                                                                                                                                                                                                                                                                                                                                                                                                                                                                                                                                                                                                                                                                                                                                                                                                         |                                           |                            |  |
| E.3. Designated Public Resources On or Near Project                                                                                                                                                                                                                                                                                                                                                                                                                                                                                                                                                                                                                                                                                                                                                                                                                                                                                                                                                                                                                                                                                                                                                                                                                                                                                                                                                                                                                                                                                                                                                                                                                                                                                                                                                                                                                                                                                                                                                                                                                                                                            | t Site                                    |                            |  |
| a. Is the project site, or any portion of it, located in a des<br>Agriculture and Markets Law, Article 25-AA, Section<br>If Yes, provide county plus district name/number:                                                                                                                                                                                                                                                                                                                                                                                                                                                                                                                                                                                                                                                                                                                                                                                                                                                                                                                                                                                                                                                                                                                                                                                                                                                                                                                                                                                                                                                                                                                                                                                                                                                                                                                                                                                                                                                                                                                                                     | 1 303 and 304?                            |                            |  |
| b. Are agricultural lands consisting of highly productive <i>i</i> . If Yes: acreage(s) on project site? <i>ii</i> . Source(s) of soil rating(s):                                                                                                                                                                                                                                                                                                                                                                                                                                                                                                                                                                                                                                                                                                                                                                                                                                                                                                                                                                                                                                                                                                                                                                                                                                                                                                                                                                                                                                                                                                                                                                                                                                                                                                                                                                                                                                                                                                                                                                              | soils present?                            |                            |  |
| c. Does the project site contain all or part of, or is it substitute. Natural Landmark?  If Yes:  i. Nature of the natural landmark: □ Biological ii. Provide brief description of landmark, including val                                                                                                                                                                                                                                                                                                                                                                                                                                                                                                                                                                                                                                                                                                                                                                                                                                                                                                                                                                                                                                                                                                                                                                                                                                                                                                                                                                                                                                                                                                                                                                                                                                                                                                                                                                                                                                                                                                                     | Community □ Geological Fea                | uture                      |  |
| d. Is the project site located in or does it adjoin a state list If Yes:  i. CEA name:  ii. Basis for designation:  iii. Designating agency and date:                                                                                                                                                                                                                                                                                                                                                                                                                                                                                                                                                                                                                                                                                                                                                                                                                                                                                                                                                                                                                                                                                                                                                                                                                                                                                                                                                                                                                                                                                                                                                                                                                                                                                                                                                                                                                                                                                                                                                                          |                                           | <del></del>                |  |

| e. Does the project site contain, or is it substantially contiguous to, a building, archaeological site, or district which is listed on, or has been nominated by the NYS Board of Historic Preservation for inclusion on, the State or National Register of Historic Places?  If Yes:                                                              | ✓ Yes No                |
|-----------------------------------------------------------------------------------------------------------------------------------------------------------------------------------------------------------------------------------------------------------------------------------------------------------------------------------------------------|-------------------------|
| <ul> <li>i. Nature of historic/archaeological resource: ☐ Archaeological Site ☐ Historic Building or District</li> <li>ii. Name: NF State Park; Schoellkopf Power Station; Chilton-Orchard Pkwy District; Park Place District; US Customs House; D</li> </ul>                                                                                       | eVeaux School District  |
| <ul><li>iii. Brief description of attributes on which listing is based:</li><li>Oldest State Park in US; former power plant site; arch. sig. residential districts; 1st federal bldg in region; and historic estate/school</li></ul>                                                                                                                | I campus.               |
| f. Is the project site, or any portion of it, located in or adjacent to an area designated as sensitive for archaeological sites on the NY State Historic Preservation Office (SHPO) archaeological site inventory?                                                                                                                                 | □Yes <b>☑</b> No        |
| <ul><li>g. Have additional archaeological or historic site(s) or resources been identified on the project site?</li><li>If Yes:</li><li>i. Describe possible resource(s): Historic-era archaeological resources.</li></ul>                                                                                                                          | <b>Z</b> Yes □No        |
| ii. Basis for identification: Phase I Cultural Resources Investigation                                                                                                                                                                                                                                                                              |                         |
| h. Is the project site within fives miles of any officially designated and publicly accessible federal, state, or local scenic or aesthetic resource?  If Yes:                                                                                                                                                                                      | <b>∠</b> Yes <b></b> No |
| <ul> <li>i. Identify resource: Great Lakes Seaway Trail, Niagara River Greenway, NF State Park, Whirlpool State Park, DeVeaux Woii. Nature of, or basis for, designation (e.g., established highway overlook, state or local park, state historic trail of etc.): Federal Scenic Byway, State-designated Greenway, and three State Parks</li> </ul> |                         |
| iii. Distance between project and resource: 0 miles.                                                                                                                                                                                                                                                                                                |                         |
| <ul> <li>i. Is the project site located within a designated river corridor under the Wild, Scenic and Recreational Rivers<br/>Program 6 NYCRR 666?</li> <li>If Yes:</li> </ul>                                                                                                                                                                      | ☐ Yes  No               |
| i. Identify the name of the river and its designation:                                                                                                                                                                                                                                                                                              |                         |
| ii. Is the activity consistent with development restrictions contained in 6NYCRR Part 666?                                                                                                                                                                                                                                                          | □Yes □No                |
| F. Additional Information Attach any additional information which may be needed to clarify your project.  If you have identified any adverse impacts which could be associated with your proposal, please describe those in measures which you propose to avoid or minimize them.                                                                   | mpacts plus any         |
| G. Verification I certify that the information provided is true to the best of my knowledge.  Applicant/Sponsor Name Thomas Donohue, Project Mgr, Parsons  Date January 6, 2016                                                                                                                                                                     |                         |
| Signature Title Prime Project Engineering Consultant                                                                                                                                                                                                                                                                                                |                         |

#### Niagara Gorge Corridor Robert Moses Parkway Removal: Main Street to Findlay Drive Niagara Falls, NY

#### Addendum to FEAF Section F. Additional Information

The New York State Office of Parks, Recreation and Historic Preservation ("State Parks"), in partnership with the New York State Department of Transportation, the City of Niagara Falls, USA Niagara Development Corporation, and the New York Power Authority are proposing construction of the Niagara Gorge Corridor: Robert Moses Parkway (RMP) Removal Project: Main Street to Findlay Drive, Niagara Falls, NY (the "Project"). The Project involves the removal of the existing RMP between Main Street and Findlay Drive (see Figure 1), a distance of almost two miles, and the reconstruction of local streets that are immediately adjacent to the RMP along this segment to provide all local/Niagara Gorge Corridor vehicular access. The Project is currently in the preliminary engineering and environmental review phase, documented in a Design Report/Environmental Assessment (DR/EA) being prepared in accordance with Federal Highway Administration (FHWA) regulations that implement the National Environmental Policy Act (NEPA) and the New York State Environmental Quality Review Act (SEQRA).

The "Build Alternative" for the Project in the DR/EA would involve specifically include (see **Figures 2, 3, and 4**) demolition of the RMP (i.e., all current vehicular lanes, former vehicular lanes used for the Robert Moses Parkway Trail, the Whirlpool Bridge Plaza overpass, and all other RMP expressway interchange/accessory facilities) from Main Street (NYS Rte 104) to Findlay Drive. The Build Alternative would also include:

- Reconstruction of Whirlpool Street from Main Street to Walnut Avenue and from Cedar Avenue to Findlay Drive as an at-grade, two-lane, 30-MPH road to accommodate north-south vehicular and potential future bus access, and removal of Whirlpool Street from Cedar Avenue to Walnut Avenue;
- Reconstruction of Third Street from Main Street to Cedar Avenue in a manner consistent with that of Whirlpool Street;
- Restoration of the landscape / habitat on lands reclaimed along the Niagara Gorge rim from the removal of the RMP with native species;
- Construction of a pedestrian / bicycle trail network along the Gorge rim (as part of the Niagara River Greenway's "Shoreline Trail" system), connecting to other trail systems and adjoining neighborhoods; and
- Incorporation of amenities / betterments associated with the above improvements.

The Project is intended to: remove the physical barrier of the expressway configuration of the RMP that effectively cuts off City neighborhoods from the Niagara Gorge; help restore the natural ecology of the Gorge rim along this segment through the reduction of paved surfaces; and redefine the area to best facilitate ecotourism and local quality of life, all while still providing sufficient multi-modal transportation access along and to this portion of the Niagara Gorge Corridor.

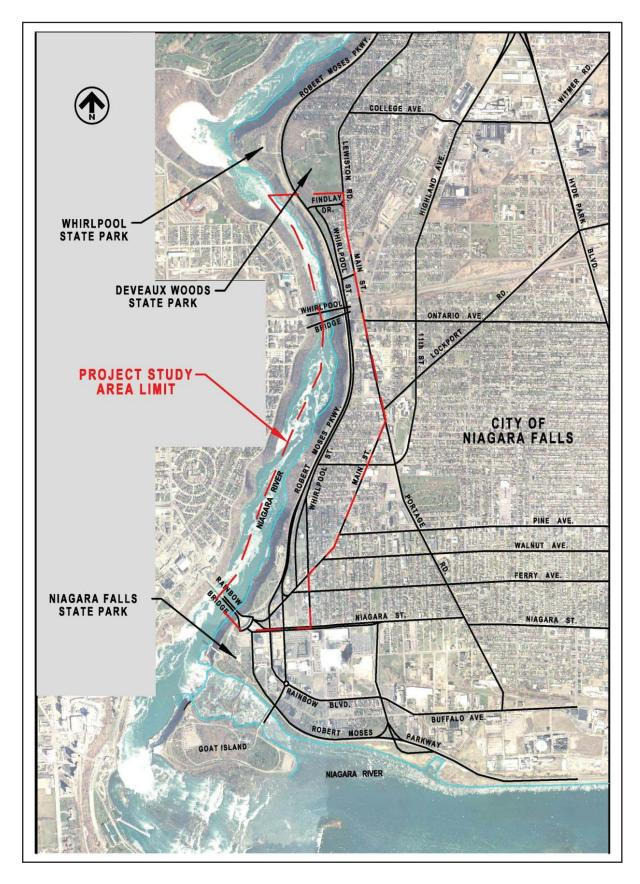
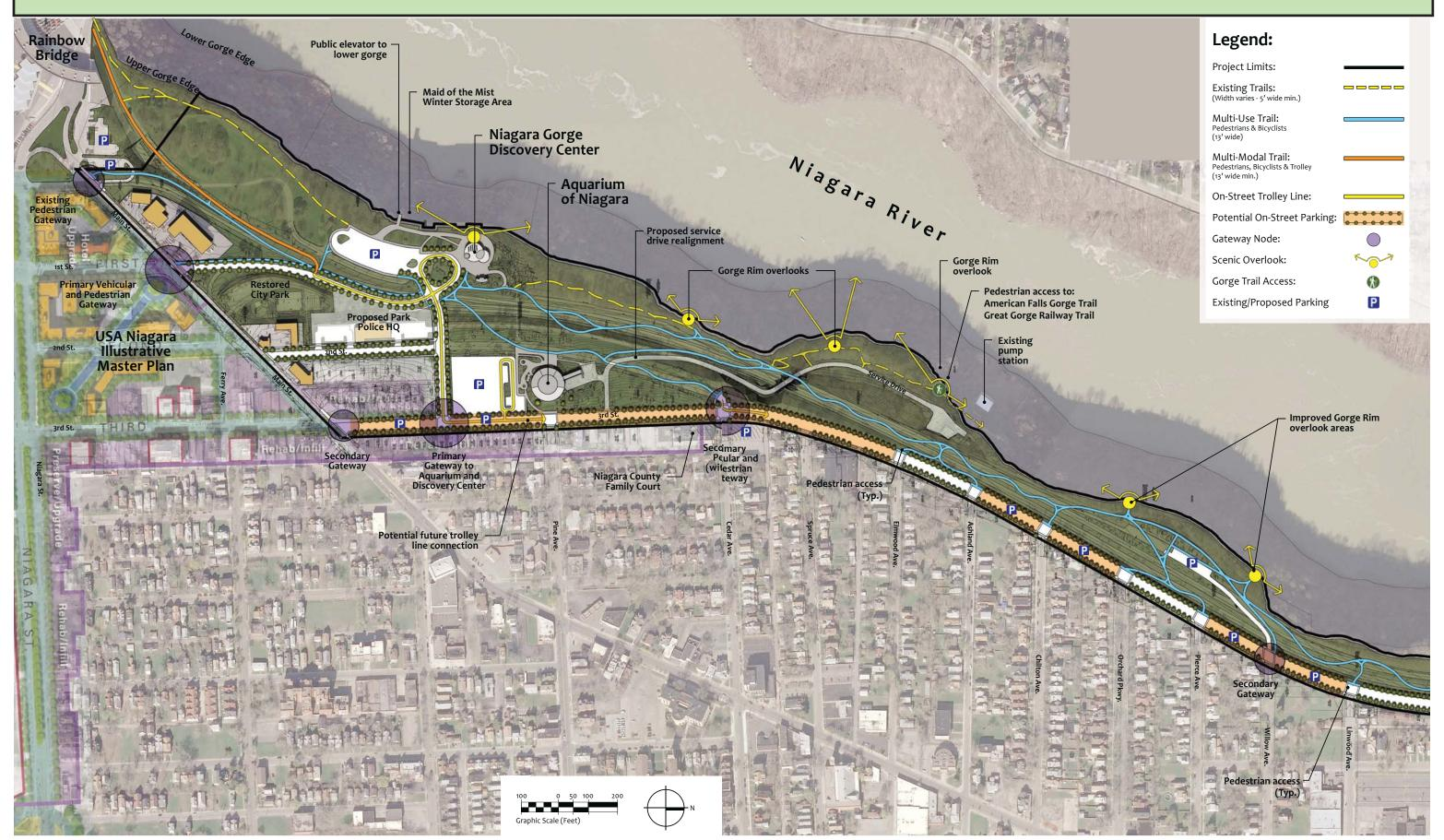


Figure 1: Project Area

### **BUILD ALTERNATIVE**



# **BUILD ALTERNATIVE - (CONTINUED)**

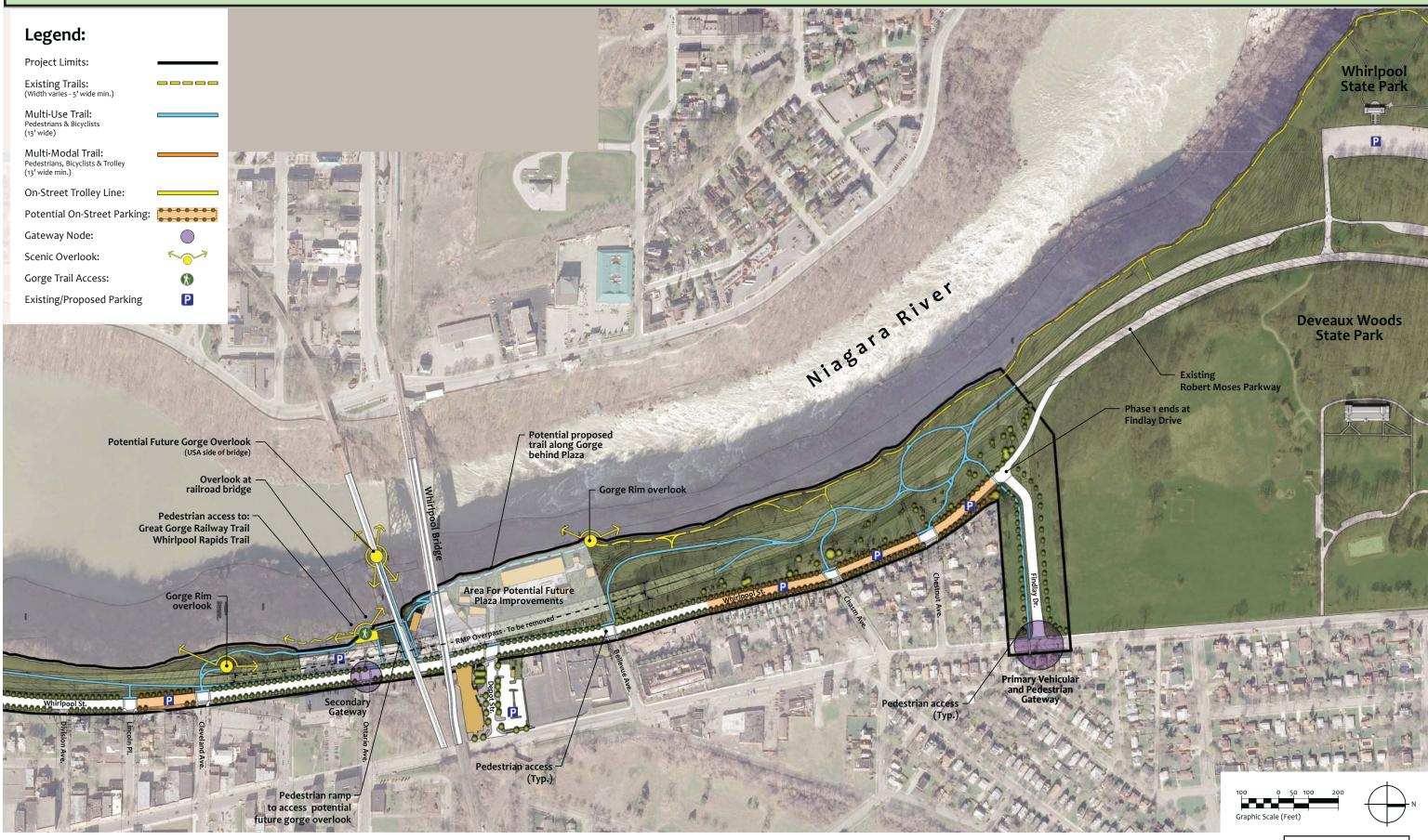






Figure 3: Existing and Proposed Configuration: Looking South at Orchard Parkway





Figure 4: Existing and Proposed Configuration: Looking North at Division Ave.

### NEW YORK STATE DEPARTMENT OF STATE COASTAL MANAGEMENT PROGRAM

#### Coastal Assessment Form

#### A. <u>INSTRUCTIONS</u> (Please print or type all answers)

- 1. State agencies shall complete this CAF for proposed actions which are subject to Part 600 of Title 19 of the NYCRR. This assessment is intended to supplement other information used by a state agency in making a determination of significance pursuant to the State Environmental Quality Review Act (see 6 NYCRR, Part 617). If it is determined that a proposed action will not have a significant effect on the environment, this assessment is intended to assist a state agency in complying with the certification requirements of 19 NYCRR Section 600.4.
- 2. If any question in Section C on this form is answered "yes", then the proposed action may affect the achievement of the coastal policies contained in Article 42 of the Executive Law. Thus, the action should be analyzed in more detail and, if necessary, modified prior to either (a) making a certification of consistency pursuant to 19 NYCRR Part 600 or, (b) making the findings required under SEQR, 6 NYCRR, Section 617.11, if the action is one for which an environmental impact statement is being prepared. If an action cannot be certified as consistent with the coastal policies, it shall not be undertaken.
- 3. Before answering the questions in Section C, the preparer of this form should review the coastal policies contained in 19 NYCRR Section 600.5. A proposed action should be evaluated as to its significant beneficial and adverse effects upon the coastal area.

#### B. DESCRIPTION OF PROPOSED ACTION

C.

| 1. | Type of state agency action (check appropriate response):                                                                                                                                                                                                                                                                                                                                                                                                          |
|----|--------------------------------------------------------------------------------------------------------------------------------------------------------------------------------------------------------------------------------------------------------------------------------------------------------------------------------------------------------------------------------------------------------------------------------------------------------------------|
|    | <ul> <li>(a) Directly undertaken (e.g. capital construction, planning activity, agency regulation, land transaction)</li> <li>(b) Financial assistance (e.g. grant, loan, subsidy)</li> <li>(c) Permit, license, certification</li> </ul>                                                                                                                                                                                                                          |
| 2. | Describe nature and extent of action:                                                                                                                                                                                                                                                                                                                                                                                                                              |
|    |                                                                                                                                                                                                                                                                                                                                                                                                                                                                    |
| 3. | Location of action:                                                                                                                                                                                                                                                                                                                                                                                                                                                |
|    | County City, Town or Village Street or Site Description                                                                                                                                                                                                                                                                                                                                                                                                            |
| 4. | If an application for the proposed action has been filed with the state agency, the following information shall be provided:                                                                                                                                                                                                                                                                                                                                       |
|    | (a) Name of applicant:                                                                                                                                                                                                                                                                                                                                                                                                                                             |
|    | (b) Mailing address:                                                                                                                                                                                                                                                                                                                                                                                                                                               |
|    | (c) Telephone Number: Area Code ()                                                                                                                                                                                                                                                                                                                                                                                                                                 |
|    | (d) State agency application number:                                                                                                                                                                                                                                                                                                                                                                                                                               |
| 5. | Will the action be directly undertaken, require funding, or approval by a federal agency?                                                                                                                                                                                                                                                                                                                                                                          |
|    | Yes No If yes, which federal agency?                                                                                                                                                                                                                                                                                                                                                                                                                               |
| CO | OASTAL ASSESSMENT (Check either "YES" or "NO" for each of the following questions)                                                                                                                                                                                                                                                                                                                                                                                 |
| 1. | Will the proposed activity be <u>located</u> in, or contiguous to, or have a <u>significant effect</u> upon any of the resource areas identified on the coastal area map:                                                                                                                                                                                                                                                                                          |
|    | (a) Significant fish or wildlife habitats?          (b) Scenic resources of statewide significance?          (c) Important agricultural lands?                                                                                                                                                                                                                                                                                                                     |
| 2. | Will the proposed activity have a <u>significant effect</u> upon:                                                                                                                                                                                                                                                                                                                                                                                                  |
|    | (a) Commercial or recreational use of fish and wildlife resources?  (b) Scenic quality of the coastal environment?  (c) Development of future, or existing water dependent uses?  (d) Operation of the State's major ports?  (e) Land and water uses within the State's small harbors?  (f) Existing or potential public recreation opportunities?  (g) Structures, sites or districts of historic, archeological or cultural significance to the State or nation? |

|       | 3. Will the proposed activity <u>involve</u> or <u>result in</u> any of the following:                                       |   |
|-------|------------------------------------------------------------------------------------------------------------------------------|---|
|       | (a) Physical alteration of two (2) acres or more of land along the shoreline, land under water or coastal waters?            |   |
|       | (b) Physical alteration of five (5) acres or more of land located elsewhere in the coastal area?                             |   |
|       | (c) Expansion of existing public services of infrastructure in undeveloped or low density areas of the coastal area?         |   |
|       | (d) Energy facility not subject to Article VII or VIII of the Public Service Law?                                            | _ |
|       | (e) Mining, excavation, filling or dredging in coastal waters?                                                               |   |
|       | (f) Reduction of existing or potential public access to or along the shore?                                                  | _ |
|       | (h) Development within a designated flood or erosion hazard area?                                                            |   |
|       | (i) Development on a beach, dune, barrier island or other natural feature that provides protection against                   |   |
|       | flooding or erosion?                                                                                                         | _ |
|       | 4. Will the proposed action be <u>located</u> in or have a <u>significant effect</u> upon an area included in an approved    |   |
|       | Local Waterfront Revitalization Program?                                                                                     | _ |
| D.    | SUBMISSION REQUIREMENTS                                                                                                      |   |
|       |                                                                                                                              |   |
|       | If any question in Section C is answered "Yes", <u>AND</u> either of the following two conditions is met:                    |   |
|       | Section B.1(a) or B.1(b) is checked; or                                                                                      |   |
|       | Section B.1(c) is checked AND B.5 is answered "Yes",                                                                         |   |
|       | <u>THEN</u> a copy of this completed Coastal Assessment Form shall be submitted to:                                          |   |
|       |                                                                                                                              |   |
|       | New York State Department of State Office of Coastal, Local Government and Community Sustainability                          |   |
|       | One Commerce Plaza                                                                                                           |   |
|       | 99 Washington Avenue, Suite 1010                                                                                             |   |
|       | Albany, New York 12231-0001                                                                                                  |   |
|       | If assistance or further information is needed to complete this form, please call the Department of State at (518) 474-6000. |   |
| Г     | DEMARKS OF ADDITIONAL INFORMATION                                                                                            |   |
| E.    | REMARKS OR ADDITIONAL INFORMATION                                                                                            |   |
|       |                                                                                                                              |   |
|       |                                                                                                                              |   |
|       |                                                                                                                              |   |
|       |                                                                                                                              |   |
|       |                                                                                                                              |   |
|       |                                                                                                                              |   |
|       |                                                                                                                              |   |
|       |                                                                                                                              |   |
|       |                                                                                                                              |   |
|       |                                                                                                                              |   |
|       |                                                                                                                              |   |
|       |                                                                                                                              |   |
|       |                                                                                                                              |   |
|       |                                                                                                                              |   |
|       |                                                                                                                              |   |
|       |                                                                                                                              |   |
|       |                                                                                                                              |   |
| Dre   | parer's Name:                                                                                                                |   |
| 110   | (Please print)                                                                                                               | _ |
| TP:41 |                                                                                                                              |   |
| 110   | e: Agency:                                                                                                                   | - |
| _     |                                                                                                                              |   |
| Tel   | ephone Number: () Date:                                                                                                      | _ |
|       |                                                                                                                              |   |
|       |                                                                                                                              |   |
|       |                                                                                                                              |   |