West River Greenway Connector Trail Public Information Meeting #2 – July 20th 2016

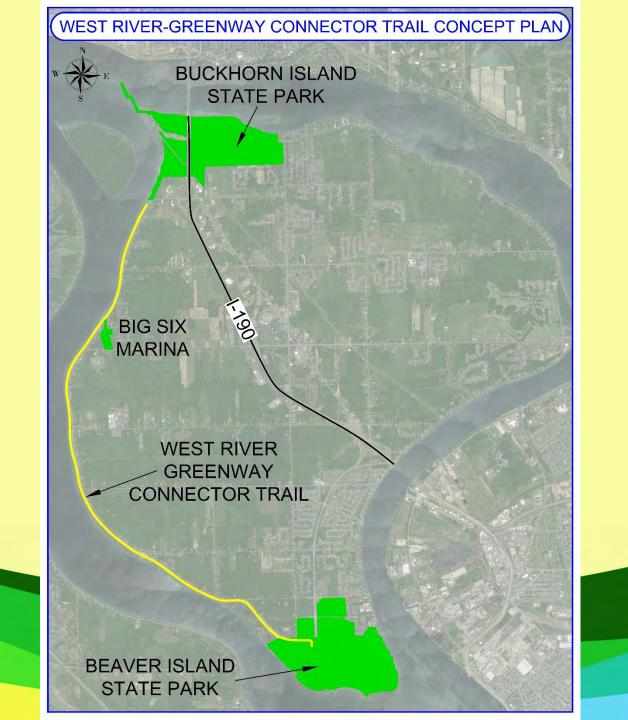




Town of Grand Island Erie County, New York **Consultant:** C&S Engineers, Inc. Victor O'Brien, P.E., Project Manager Tim Hughes, P.E., Project Principal



New YORK STATE OF OPPORTUNITY. and Historic Preservation





Background

- Transportation Alternatives Program (TAP)
- Grant application submitted June 2014
- Applicant: Town of Grand Island
- Sponsor: New York State Office of Parks, Recreation & Historic Preservation (Parks)
- Grant approved October 2014





Budget

- Total budget \$2.5 million (design, construction)
- 64% Federal Funding (TAP Grant)
- 36% State Parks/Regional Funding





Project Objectives

- Provide an alternative transportation connection between the cities of Buffalo and Niagara Falls that will be safer for nonmotorized vehicles
- Provide a critical missing link in the Niagara River Greenway Trail system
- Enhance **connectivity** and improve pedestrian & bicycle **safety**
- Improve air quality
- Promote health through physical activity
- Construct the **entire** connector trail





Public Information Meetings

- General public meeting October 6, 2015
- Focus group/stakeholders meetings November 10, 2015
 - Buffalo Riverkeeper/Go Bike Buffalo/Niagara River Greenway Commission
 - Grand Island Recreation & Conservation Boards
 - West River Homeowners Association





Summary of Public Comments

- Concern with guardrail, signs, and other obstructions that would potentially effect view of the river
- Safety concerns-close proximity to 55mph parkway; intersections with side streets
- Convert existing roadway to trail to avoid extra pavement
- Existing & future maintenance concerns with regard to mowing
- Proximity of trail to homes on West Oakfield Road
- Brush clearing and other environmental concerns
- Consider other locations in the town



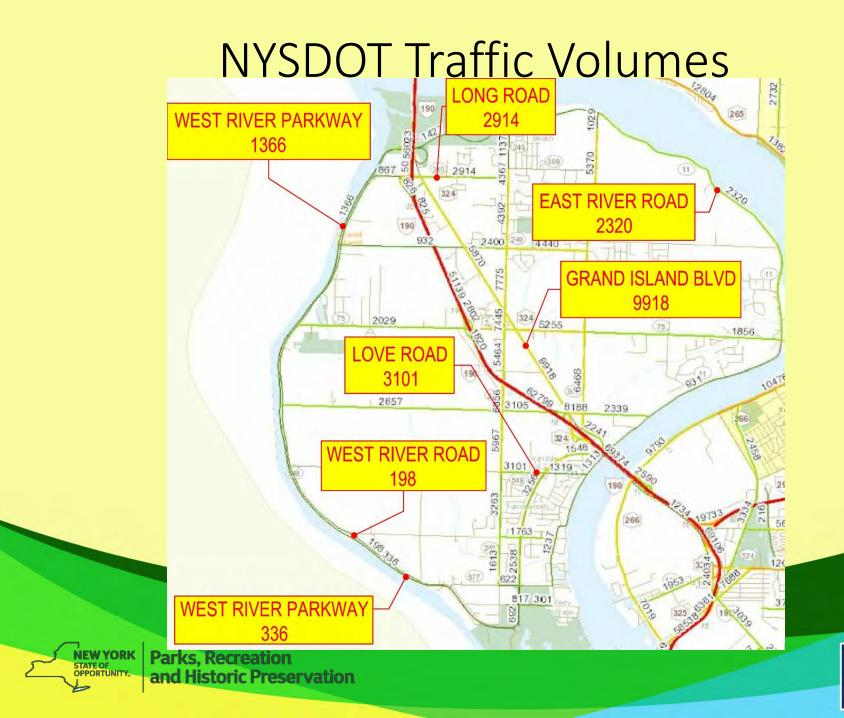


Three Alternatives Evaluated

- 1. Construct new 10' wide trail from Beaver Island State Park to Long Road between the existing parkway and the Niagara River.
- 2. Identical to alternative 1 except the trail will cross the parkway at Alt Road and use the median and existing snowmobile trail to connect to the Spaulding Trail.
- 3. Close West River Parkway to vehicular traffic between Long Road and Oakfield Road and reuse existing pavement for trail.









Preferred Alternative-Alternative Three:

Closing the parkway and re-purposing pavement as the new greenway trail.

- Strongly supported by NY State Parks and Town of Grand Island based on analysis.
- Meets all project objectives
- Causes the least environmental impact.
- Is practical, sustainable and park friendly.
- Addresses most safety, access and resident viewshed concerns.
- Minimal impact on maintenance operations/cost.



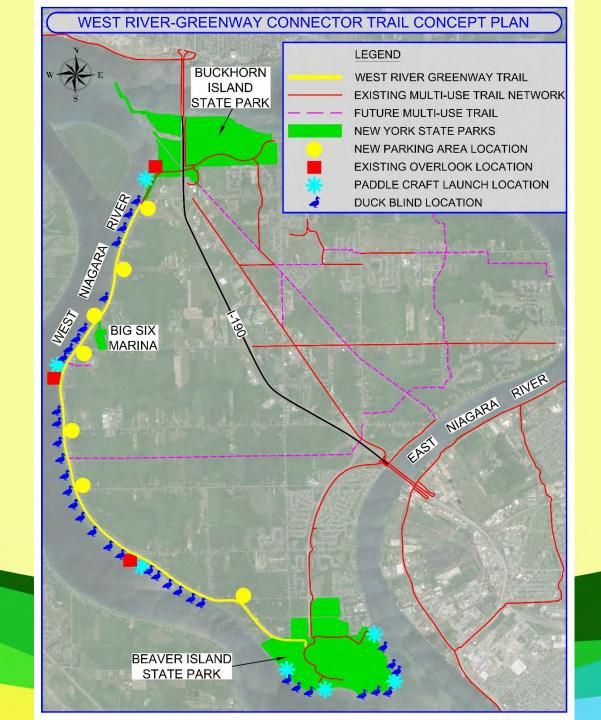


Comparison of Alternatives

Alternatives			
Category	1-Off road	2-Off road	3-On parkway
Construction Cost	\$2.98 million	\$2.96 million	\$1.81 million
Wetland Impacts	0.25 acres	0.25 acres	0.23 acres
Tree Removal	20	8	8
Brush/woods Clearing	1.86 acres	2.45 acres	0.24 acres







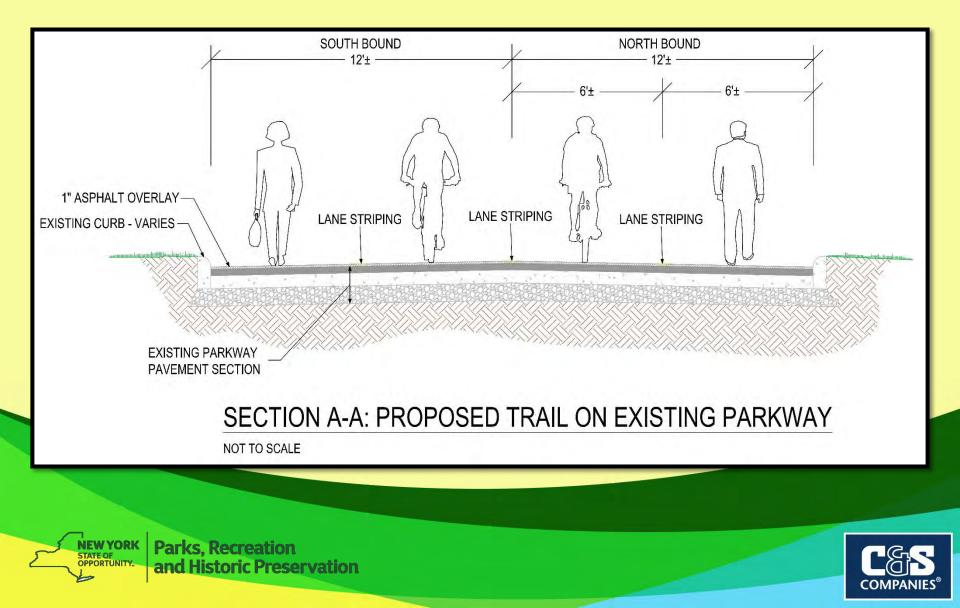


Typical Trail on Existing Parkway





Section View



Section View

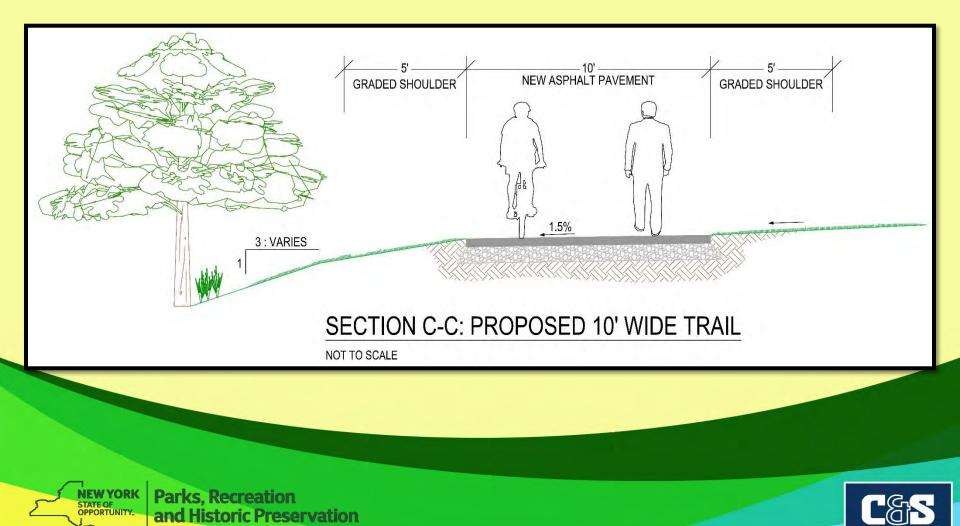


Typical 10' Wide Paved Trail





Section View



COMPANI

Enlarged View of Transition to Parkway

WEST OAKFIELD ROAD

and the second second

WEST RIVER PARKWAY

ASPHALT / CONCRETE --PAVEMENT TO BE REMOVED

PARKROAD

10' WIDE TRAIL

LINEW LANDSCAPING/LAWN

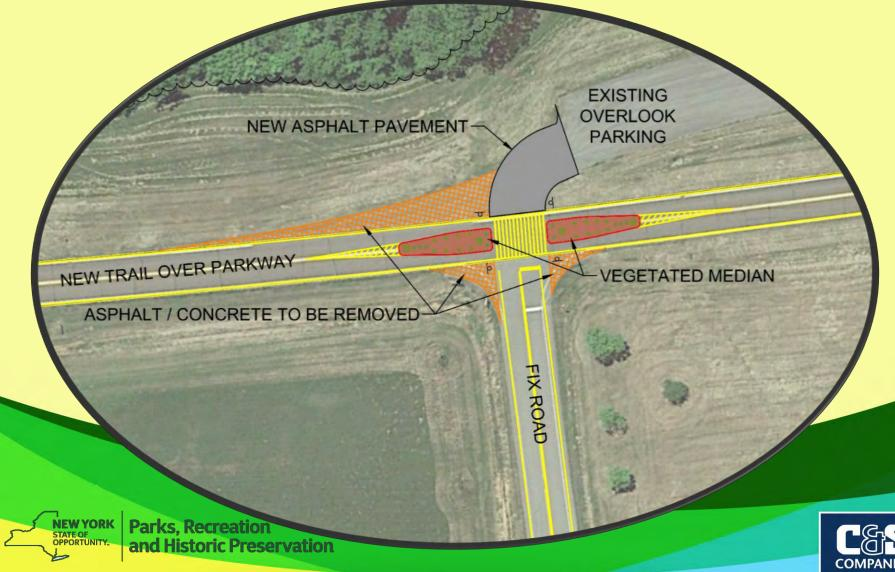
NEW TRAIL ON PARKWAY

EAST OAKFIELD ROAD

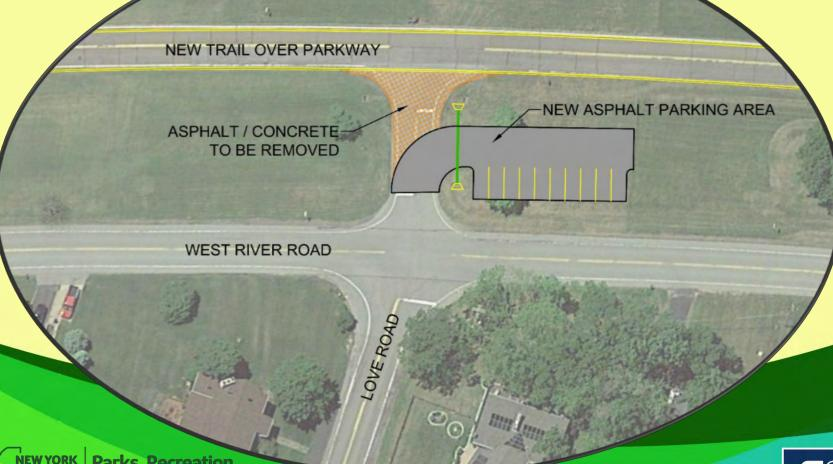
NEW YORK STATE OF OPPORTUNITY. Parks, Recreation and Historic Preservation



Enlarged View of Intersection at Fix Road Overlook



Enlarged View of New Parking Area at Love Road Intersection





Parks, Recreation and Historic Preservation

STATE OF OPPORTUNITY.

Next Steps

- NYSDOT Design Approval Fall 2016
- Final Design Spring 2017
- Bid Summer 2017
- Construction Begins Fall 2017
- Construction Complete Summer 2018





Comments



